Cash Special Utility District 2024 Water Conservation and Water Resource and Emergency Management Plan

Adopted on

Cash Special Utility District

TABLE OF CONTENTS

Water Conservation Plan

1.00	In	troduction	.1
1.0	1	Minimum Regulatory Requirements Checklist	. 1
1.0	2	Additional Requirements and Guidance	.1
2.00	V	/ater Utility Profile	.3
2.0	1	Description of the Service Area	.3
2.0	2	Water Utility Profile	.3
3.00	V	/ater Conservation Goals	.3
3.0	1	5- and 10-Year Goals	.3
3.0	2	Method for Tracking	.4
4.00	М	etering, Records and Water Loss Control	.4
4.0	1	Metering Program	.4
4.0	2	Monitoring and Record Management Program	.5
4.0	3	Water Loss Control Program	.5
5.00	C	ontract Requirements for Wholesale Customers	.5
6.00	R	eservoir System Operations Plan	.6
7.00	C	onservation Plan Adoption and Enforcement	.6
7.0	1	Means of Implementation and Enforcement	.6
7.0	2	Review and Update of Water Conservation Pla	.6
7.0	3	Regional Water Planning Group and NTMWD Notification	.7
8.00	M	/ater Conservation Program	.7
8.0	1	Public Education Program	.7
Д		NTMWD Public Education Program and Technical Assistance	.7
В		Public Education Program	.0
8.0	2	Required Conservation Strategies	.1
Д		TCEQ Conservation Plan Requirements 1	.1
B		Conservation Coordinator 1	.1
C		Water Conservation Pricing	.1

Cash Special Utility District

D.	Ordinances, Plumbing Codes, or Rules on Water-Conserving Fixtures				
E.	Reuse and Recycling of Wastewater				
F.	Year-Round Outdoor Watering Schedules				
G.	Time of Day Watering Schedule				
H.	Irrigation System Requirements for New and Commercial Systems				
I.	Water Waste Provisions				
8.03	Additional Conservation Strategies				
A.	Use of ET-Based Weekly Watering Advice/Recommendations				
В.	Additional Water Waste Provisions Error! Bookmark not def	fined.			
C.	Park/Athletic Field Conservation Error! Bookmark not def	fined.			
D.	Golf Course Conservation and Reuse Error! Bookmark not def	ined.			
E.	Use of Licensed Irrigators to Inspect and Review All Irrigation Permits and Plans Error! Bookmark not defined.				
F.	ICIM Recommendations Error! Bookmark not det	ined.			
1.00	Introduction	1			
1.01	Minimum Regulatory Requirements	1			
2.00 Implementation and Enforcement					
2.01 Provisions to Inform the Public and Opportunity for Input					
2.02 Program for Continuing Public Education and Information					
2.03 Coordination with the Regional Water Planning Groups and NTMWD					
2.04	Initiation and Termination of Water Resource Management Statges	2			
A.	A. Inititation of a Water Resource Management Stage2				
B. Termination of a Water Resource Management Stage					
2.05	2.05 Procedure for Granting Variances to the Plan				
2.06 Procedures for Enforcing Mandatory Water use Restrictions					
2.07 Review and Update of Water Resource and Emergency Management Plan					
3.00 Water Resource and Emergency Management Plan					
3.01	Water Resource Management – Stage 1	6			
A.	Initiation and Termination Criteria for Stage 1	6			
В.	Goal for Use Reduction Under Stage 1	7			

Cash Special Utility District

C.	Water Management Measures Available Under Stage 1	8
3.02	Water Resource ManagemEnt – Stage 2	
A.	Initiation and Termination Criteria for Stage 2	8
Β.	Goal for Use Reduction Under Stage 2	
C.	Water Management Measures Available Under Stage 2	10
3.03	Water Resource Management – Stage 3	
Α.	Initiation and Termination Criteria for Stage 3	
B.	Goal for Use Reduction Under Stage 3	
C.	Water Management Measures Available Under Stage 3	

Cash Special Utility District

APPENDICES

- APPENDIX A List of References
- APPENDIX B Texas Administrative Code Title 30 Chapter 288
- APPENDIX C TCEQ Water Utility Profile
- APPENDIX D NTMWD Member City and Customer Annual Water Conservation Report
- APPENDIX E TCEQ Water Conservation Implementation Report
- APPENDIX F Letters to Regional Water Planning Group and NTMWD
- APPENDIX G Adoption of Plans
- APPENDIX H Enforcement Ordinance (Illegal Water Connections and Theft of Water)
- APPENDIX I Landscape Ordinance

DEFINITIONS

AQUATIC LIFE means a vertebrate organism dependent upon an aquatic environment to sustain its life.

ATHLETIC FIELD means a public sports competition field, the essential feature of which is turf grass, used primarily for organized sports practice, competition or exhibition events for schools, professional sports and league play sanctioned by the utility providing retail water supply.

BEST MANAGEMENT PRACTICES (BMPs) are voluntary efficiency measures that save a quantifiable amount of water, either directly or indirectly, and that can be implemented within a specific time frame.

COMMERCIAL VEHICLE WASH FACILITY means a permanently located business that washes vehicles or other mobile equipment with water or water-based products, including but not limited to self-service car washes, full-service car washes, roll-over/in-bay style car washes, and facilities managing vehicle fleets or vehicle inventory.

COMMERCIAL FACILITY means business or industrial buildings and the associated landscaping, but does not include the fairways, greens, or tees of a golf course.

CONSERVATION includes those practices, techniques, and technologies that reduce the consumption of water, reduce the loss or waste of water, improve the efficiency in the use of water, or increase the recycling and reuse of water so that a water supply is made available for future or alternative uses.

COOL SEASON GRASSES are varieties of turf grass that grow best in cool climates primarily in northern and central regions of the U.S. Cool season grasses include but are not limited to perennial and annual rye grass, Kentucky blue grass and fescues.

CUSTOMERS include those entities to whom NTMWD provides wholesale water that are not member cities of NTMWD.

DESIGNATED OUTDOOR WATER USE DAY means a day prescribed by a rule on which a person is permitted to irrigate outdoors.

DRIP IRRIGATION is a type of micro-irrigation system that operates at low pressure and delivers water in slow, small drips to individual plants or groups of plants through a network of plastic conduits and emitters; also called trickle irrigation.

DROUGHT, for the purposes of this report, means an extended period of time when an area receives insufficient amounts of rainfall to replenish the water supply, causing water supply sources (in this case reservoirs) to be depleted.

Cash Special Utility District

ET/SMART CONTROLLERS are irrigation controllers that adjust their schedule and run times based on weather (ET) data. These controllers are designed to replace the amount of water lost to evapotranspiration.

EVAPOTRANSPIRATION (ET) represents the amount of water lost from plant material to evaporation and transpiration. The amount of ET can be estimated based on the temperature, wind, and relative humidity.

EXECUTIVE DIRECTOR means the Executive Director of NTMWD and includes a person the Executive Director has designated to administer or perform any task, duty, function, role, or action related to this Plan or on behalf of the Executive Director.

FOUNDATION WATERING means an application of water to the soils directly abutting (within 2 feet of) the foundation of a building or structure.

INTERACTIVE WATER FEATURES means water sprays, dancing water jets, waterfalls, dumping buckets, shooting water cannons, inflatable pools, temporary splash toys or pools, slip-n-slides, or splash pads that are maintained for recreation.

IRRIGATION SYSTEM means a permanently installed, custom-made, site-specific system of delivering water generally for landscape irrigation via a system of pipes or other conduits installed below ground.

LANDSCAPE means any plant material on a property, including any tree, shrub, vine, herb, flower, succulent, ground cover, grass or turf species, that is growing or has been planted out of doors.

MEMBER CITIES include the cities of Allen, Farmersville, Forney, Frisco, Garland, McKinney, Mesquite, Plano, Princeton, Richardson, Rockwall, Royse City, and Wylie, Texas, which are members of NTMWD.

MUNICIPAL USE means the use of potable water provided by a public water supplier as well as the use of treated wastewater effluent for residential, commercial, industrial, agricultural, institutional, and wholesale uses.

NEW LANDSCAPE means: (a) vegetation installed at the time of the construction of a residential or commercial facility; (b) installed as part of a governmental entity's capital improvement project; or (c) installed to stabilize an area disturbed by construction.

ORNAMENTAL FOUNTAIN means an artificially created structure from which a jet, stream, or flow of treated water emanates and is not typically utilized for the preservation of aquatic life.

POND is considered to be a still body of water with a surface area of 500 square feet or more. This does not include recreational swimming pools.

Cash Special Utility District

PUBLIC WATER SUPPLIER is an individual or entity that supplies water to the public for human consumption.

REGIONAL WATER PLANNING GROUP is a group established by the Texas Water Development Board to prepare a regional water plan under Texas Water Code §16.053.

REGULATED IRRIGATION PROPERTY means any property of a designated customer class (i.e., commercial) that uses one million gallons of water or more for irrigation purposes in a single calendar year or is greater than one acre in size.

RESIDENTIAL GALLONS PER CAPITA PER DAY (RESIDENTIAL GPCD) means the total gallons sold for retail residential use by a public water supplier divided by the residential population served and then divided by the number of days in the year.

RETAIL CUSTOMERS include those customers to whom the utility provides retail water from a water meter.

REUSE is the authorized use for one or more beneficial purposes of use of water that remains unconsumed after the water is used for the original purpose of use and before that water is either disposed of or discharged or otherwise allowed to flow into a watercourse, lake, or other body of state-owned water.

SOAKER HOSE means a perforated or permeable garden-type hose or pipe that is laid above ground that provides irrigation at a slow and constant rate.

SPRINKLER/SPRAY IRRIGATION is the method of applying water in a controlled manner that is similar to rainfall. The water is distributed through a network that may consist of pumps, valves, pipes, and sprinklers.

SPRINKLER means an above-ground water distribution device that may be attached to a garden hose.

RECREATIONAL/SWIMMING POOL is defined as a body of water that involves contact recreation. This includes activities that are presumed to involve a significant risk of ingestion of water (e.g. wading by children, swimming, water skiing, diving, tubing, surfing, etc.)

TOTAL GALLONS PER CAPITA PER DAY (TOTAL GPCD) means the total amount of water diverted and/or pumped for potable use less wholesale sales divided by the total permanent population divided by the days of the year. Diversion volumes of reuse as defined in TAC §288.1 shall be credited against total diversion volumes for the purposes of calculating GPCD for targets and goals.

WATER CONSERVATION COORDINATOR is the person designated by a retail public water supplier that is responsible for implementing a water conservation plan.

Cash Special Utility District

WATER CONSERVATION PLAN means the Member City or Customer water conservation plan approved and adopted by the utility.

WATER RESOURCE AND EMERGENCY MANAGEMENT PLAN means a plan for temporary supply management and demand management responses to temporary and potentially recurring water supply shortages and other water supply emergencies required by Texas Administrative Code Title 30, Chapter 288, Subchapter B. This is sometimes called a drought contingency plan.

Cash Special Utility District

ABBREVIATIONS

Ac-Ft/Yr	Acre-Feet per Year
BMP	Best Management Practices
CDC	Centers for Disease Control and Prevention
DWU	
E&O	Education and Outreach
ED	Executive Director
EPA	Environmental Protection Agency
ET	Evapotranspiration
FNI	Freese and Nichols, Inc.
gpf	Gallons per Flush
gpm	Gallons per Minute
LAMP	Linear Asset Management Plan
LRWSP	Long Range Water Supply Plan
FWSD	Fresh Water Supply District
GPCD	
ICIM	Industrial, Commercial, Institutional and Multifamily
MGD	
MUD	Municipal Utility District
NCTCOG	North Central Texas Council of Governments
NTMWD	North Texas Municipal Water District
SUD	Special Utility District
TCEQ	Texas Commission on Environmental Quality
TRWD	
TWDB	Texas Water Development Board
UTRWD	Upper Trinity Regional Water District
UD	Utility District
WCAC	Water Conservation Advisory Council
WCP	Water Conservation Plan
WREMP	Water Resource and Emergency Management Plan
WSC	Water Supply Corporation
WENNT	Water Efficiency Network of North Texas
WTP	
WWTP	

2024 Water Conservation Plan

This Water Conservation Plan has been developed in accordance with the requirements of 30 Texas Administrative Code (TAC) Chapter 288. A copy of the version of 30 TAC Chapter 288 in place at the time of this Plan preparation is included in Appendix B.

1.00 INTRODUCTION

Cash Special Utility District is a Customer of the North Texas Municipal Water District (NTMWD). This Plan was developed following TCEQ guidelines and requirements governing the development of water conservation plans.

The goal of the Water Conservation Plan is to serve as good stewards of water resources by preserving water supplies for essential uses and the protection of public health. The objectives to achieve this goal are as follows:

- To reduce the loss and waste of water.
- To improve efficiency in both indoor and outdoor water use.
- To maximize the level of recycling and reuse.
- To protect and preserve environmental resources.
- To extend the life of current water supplies.
- To raise public awareness of water conservation and encourage responsible personal behavior through public education programs.

1.01 MINIMUM REGULATORY REQUIREMENTS CHECKLIST

A water conservation plan is defined as "[a] strategy or combination of strategies for reducing the volume of water withdrawn from a water supply source, for reducing the loss or waste of water, for maintaining or improving the efficiency in the use of water, for increasing the recycling and reuse of water, and for preventing the pollution of water. A water conservation plan may be a separate document identified as such or may be contained within another water management document". Recognizing the need for efficient use of existing water supplies, TCEQ has developed guidelines and requirements governing the development of water conservation and drought contingency plans. The minimum TCEQ requirements and where they are addressed within this document are included in **Appendix B**.

1.02 ADDITIONAL REQUIREMENTS AND GUIDANCE

In addition to TCEQ rules regarding water conservation, this Plan also incorporates both minimum requirements as required from NTMWD and elements from several conservation initiatives.

 2024 NTMWD Water Conservation Plan – Member Cities and Customers of the NTMWD are required to implement water conservation strategies as designated in the NTMWD Water Conservation Plan. These strategies

represent minimum measures to be implemented and enforced to promote water conservation and are to remain in effect on a permanent basis.

- Guidance and Methodology for Reporting on Water Conservation and Water Use - Developed by TWDB and TCEQ in consultation with the Water Conservation Advisory Council (the Guidance). The Guidance was developed in response to a charge by the 82nd Texas Legislature to develop water use and calculation methodology and guidance for preparation of water use reports and water conservation plans in accordance with TCEQ rules.
- North Texas Regional Landscape Initiative The North Texas regional water providers (NTMWD, DWU and TRWD) collaborated to create the Regional Landscape Initiatives. This document was developed as a resource of best management practices for municipal staff to help reduce water waste and encourage long-term water conservation in the North Texas region. Information consists of the background, importance, and benefits of each BMP and key talking points to consider when implementing the strategy. Several of the optional water management measures included in this Plan are from this collaborative initiative.

2.00 WATER UTILITY PROFILE

This section contains a description of Cash Special Utility District's service area and water system. This information can also be reviewed in **Appendix C**, which contains a completed TCEQ Water Utility Profile

2.01 DESCRIPTION OF THE SERVICE AREA

Cash Special Utility District service area covers 250 square miles, in portions of Hunt, Rockwall, Rains and Hopkins Counties. Total connections: 7,610 with an estimated population of 21,000.

2.02 WATER UTILITY PROFILE

Cash Special Utility District's existing water supply is composed of the following sources.

- Purchased Treated Water from NTMWD
- Cash SUD Lake Tawakoni Water Treatment Plant

3.00 WATER CONSERVATION GOALS

TCEQ rules require the adoption of specific 5-year and 10-year water conservation goals for a water conservation plan.

3.01 5- AND 10-YEAR GOALS

Per capita water use varies from year to year based on several factors including weather conditions, changing demographics and other variables. The TWDB requires specific 5- and 10-year goals which are summarized in **Table 1**.

	Historic 5-Year Average	Baseline	5-Year Goal 2029	10-Year Goal 2034
Total (GPCD) ¹	86	91	81	77
Residential (GPCD) ²	70	80	75	58
ICIM (GPCD) ³	3	4	12	11
Water Loss (GPCD) ⁴	8	4	7	6
Water Loss (Percentage)⁵	10%	10%	9%	8%

¹Total GPCD = (Total Gallons in System / Permanent Population) / 365

²Residential GPCD = (Gallons Used for Residential Use / Residential Population) / 365

³ICIM GPCD = (Gallons Used for Industrial, Commercial, Institutional and Multi-family Use / Permanent Population) / 365

⁴Water Loss GPCD = (Total Water Loss / Permanent Population) / 365

⁵Water Loss Percentage = (Total Water Loss / Total Gallons in System) x 100; or (Water Loss GPCD / Total GPCD) x 100

3.02 METHOD FOR TRACKING

NTMWD requires Member Cities and Customers to complete annual conservation reports by March 31 of the following year and submit them to NTMWD. A copy of the form is included as **Appendix D**.

The completion of this Annual Water Conservation Report allows Cash Special Utility District to track the effectiveness of its water conservation programs over time and reassess those programs that are not providing water savings, ensuring maximum water use efficiency and greater levels of conservation.

4.00 METERING, RECORDS AND WATER LOSS CONTROL

4.01 METERING PROGRAM

One of the key elements in water conservation is careful tracking of water use and control of losses. Careful metering of water deliveries and water use, detection and repair of leaks in the distribution system, and regular monitoring of unaccounted water are important in controlling losses.

ACCURATE METERING OF TREATED WATER DELIVERIES FROM NTMWD

Accurate metering of water diversions and deliveries, detection, and repair of leaks in the raw water transmission and potable water distribution systems and regular monitoring of nonrevenue water are important elements of NTMWD's program to control losses. Water deliveries from NTMWD are metered by NTMWD using meters with accuracy of ±2%. These meters are calibrated on an annual basis by NTMWD to maintain the required accuracy.

METERING OF CUSTOMER AND PUBLIC USES

The District supplies all of the water used by its customer and wholesale customers. Water deliveries are metered by the District using meters with accuracy of $\pm 2\%$. All residential meters have been replaced with new radio read meters. These meters will be tested upon customers request and changed out if the meter fails to read within the AWWA standards. All residential meters will be replaced after 10 years or 1 million gallons usage. All Wholesale Customers and Distribution Pressure Plain Meters are calibrated on a yearly basis to maintain the required accuracy.

METER TESTING, REPAIR AND REPLACEMENT

All customers meters will be replaced as above.

4.02 MONITORING AND RECORD MANAGEMENT PROGRAM

As required by TAC Title 30, Chapter 288, a record management system should allow for the separation of water sales and uses into residential, commercial, public/institutional, and industrial categories. This information is included in the NTMWD annual water conservation report that is included in **Appendix D**.

4.03 WATER LOSS CONTROL PROGRAM

DETERMINATION AND CONTROL OF WATER LOSS

Total water loss is the difference between treated water pumped and authorized consumption or metered deliveries to customers. Authorized consumption includes billed metered uses, unbilled metered uses, and unbilled unmetered uses such as firefighting and releases for flushing of lines.

Water losses include two categories:

- Apparent losses such as inaccuracies in customer meters. (Customer meters tend to run more slowly as they age and under-report actual use). Unauthorized consumption due to illegal connections and theft.
- Real losses due to water main breaks and leaks in the water distribution system and unreported losses.

LEAK DETECTION AND REPAIR

As described above, District personnel are asked to look for and report evidence of leaks in the water distribution system. Areas of the water distribution system in which numerous leaks and line breaks occur are targeted for replacement as funds are available. Cash SUD uses a SCADA system to monitor the flow and pressure in the lines, any irregularities causes a technician to go investigate.

5.00 CONTRACT REQUIREMENTS FOR WHOLESALE CUSTOMERS

Every water supply contract entered into or renewed after official adoption of this water conservation plan, including any contract extension, will include a requirement that each wholesale customer of Cash Special Utility District must develop and implement a water conservation plan and water conservation measures. If the customer intends to resell the water, then the contract between the initial supplier and customer must specify that the contract for the resale of the water must have water conservation requirements so that each successive customer in the resale of the water will be required to implement water conservation measures in accordance with the provisions of Title 30 TAC Chapter 288.

6.00 RESERVOIR SYSTEM OPERATIONS PLAN

Cash Special Utility District purchases treated water from NTMWD and does not have surface water supplies for which to implement a reservoir system operations plan. NTMWD operates multiple sources of water supply as a system. The operation of the reservoir system is intended to optimize the use of the District's sources (within the constraints of existing water rights) while minimizing energy use cost for pumping, maintaining water quality, minimizing potential impacts on recreational users of the reservoirs and fish and wildlife.

7.00 CONSERVATION PLAN ADOPTION AND ENFORCEMENT

7.01 MEANS OF IMPLEMENTATION AND ENFORCEMENT

Staff will implement the Plan in accordance with adoption of the Plan. **Appendix G** contains a copy of the order adopted regarding this Plan. The document designates responsible officials to implement and enforce the Plan.

Refuse to provide water service at sites of new construction or substantial remodeling for customers who do not meet requirements for water conservation fixtures as established by International Plumbing Code and Amendments.

Discontinuing service for customers who fail to pay their water bill.

Analyzing water rates and adjusting them to eliminate conservation abuse.

Issuance of penalties or fines for users of water who do not comply with the provisions of the adopted plan.

Discontinuing water service to irrigation meters and fire hydrant meters under describe drought conditions.

New Construction sites, or substantial remodeling, that do not meet International Plumbing Code and Amendments on Water Conservation requirements will not be provided water service.

Customers Accounts who fail to pay their water bill will have their water service discontinued.

Water Rates will be analyzed and adjusted to prevent conservation abuse.

7.02 REVIEW AND UPDATE OF WATER CONSERVATION PLAN

TCEQ requires that the water conservation plan be updated every five years. This Plan will be updated as required and as appropriate based on new or updated information.

7.03 REGIONAL WATER PLANNING GROUP AND NTMWD NOTIFICATION

In accordance with TCEQ regulations, a copy of this water conservation plan was provided to the Regions C & D Water Planning Groups. In accordance with NTMWD contractual requirements, a copy of this water conservation plan was also sent to NTMWD. **Appendix F** includes a copy of the letters sent.

8.00 WATER CONSERVATION PROGRAM

8.01 PUBLIC EDUCATION PROGRAM

NTMWD PUBLIC EDUCATION PROGRAM AND TECHNICAL ASSISTANCE

Cash Special Utility District obtains water conservation support from the NTMWD. This includes several public education and outreach efforts such as:

- Beginning in 2006 and continuing through 2018, NTMWD invested in the development and implementation of the "Water IQ: Know Your Water" campaign, including newspaper ads, radio spots, billboards, a website, and other forms of communication all intended to educate the public regarding water use and water conservation. During the 2017 campaign, over a quarter of a million people were reached by the program through media relations, outreach and interactive media. The total audience reached through the campaign in 2017 was over 88 million impressions.
- In 2013, NTMWD participated in the "Water My Yard" program to install weather stations throughout its service area to provide consumers with a weekly email or text message and information through the Water My Yard website recommending the adequate amount of supplemental water that is needed to maintain healthy grass in specific locations. This service represents the largest network of weather stations providing ET-based irrigation recommendations in the state of Texas and provides the public with advanced information regarding outdoor irrigation needs, thereby reducing water use. Through a series of selections on the type of irrigation system a consumer has, a weekly email or text message is provided that will recommend how long (in minutes) that an irrigation system needs to run based on the past seven days of weather. This recommendation provides the actual amount of supplemental water that is required for a healthy lawn based on research of the Texas A&M Agrilife Extension Service and proven technologies.
- "Water4Otter" is a water conservation campaign for kids launched by NTMWD in 2014. It is based on the insight that most parents agree they would listen if their kids asked them to conserve water. The TWDB awarded the NTMWD a conservation grant to develop Water4Otter as a model program that could be used throughout the state. The 2023 program included 22 performances at 11 schools in eight different ISDs

including stops at elementary schools in Wylie, Garland, Mesquite, Plano, Princeton, Richardson, and Royse City.

- "Love Lavon Lake" is a water conservation campaign designed to help North Texans know their primary water source. The campaign launched in 2018 with a call to action to, "Conserve your water source. Love Lavon Lake". The campaign was based on market research showing the more people know the source of their drinking water, the more likely they are to use it wisely and efficiently.
- NTMWD implemented the "#PledgetoPlantSmart" initiative that seeks to inspire
 positive change in water conservation by encouraging North Texas residents to do their
 part and plant smart by selecting native or adapted plants for their garden and
 landscaping.

NTMWD also participates in a regional outreach campaign called "Water is Awesome" partnering with the City of Dallas and Tarrant Regional Water District. NTMWD Member Cities and Customers have access to the campaign materials which include:

- In 2019, an additional tagline, "Keep Texas Water on Tap", was incorporated to promote the Water is Awesome brand and direct traffic to waterisawesome.com.
- In 2020, a "customer city toolkit" provided customizable resources allowing cities to incorporate their logos with the campaign brand for their website, social media, and print. Cities are encouraged to use campaign resources to advance conservation efforts.
- In 2021, the regional water providers collaborated to create the Regional Landscape Initiatives. This document was developed as a resource of best management practices for municipal staff to help reduce water waste and encourage long-term water conservation in the North Texas region. Information consists of the background, importance, and benefits of each BMP and key talking points to consider when implementing the strategy. Several of the optional water management measures included in this Plan are from this collaborative initiative.
- The 2023 campaign will include a focus on short HGTV-style web series about converting yards into drought-resistant, water-conservative yardscapes.

Conservation materials and more are made available to Member Cities and Customers through an online portal that is hosted by NTMWD. In addition to the portal the NTMWD actively provides technical assistance through the following:

 NTMWD holds Regularly Scheduled Meetings with Member Cities and Customers for water supply updates, public campaign strategies, and legislative activities related to water and water conservation.

- NTMWD purchases American Water Works Association Research Foundation Publications for use by Member Cities and Customers to further enhance resources for water efficiency, water rate structures, etc. Additionally, NTMWD pays for Member City and Customer membership to the Alliance for Water Efficiency.
- To assist its Member Cities and Customers in the development of their own water conservation plans, NTMWD has developed a Model Water Conservation Plan for NTMWD Member Cities and Customers. The Model Water Conservation Plan addresses TCEQ requirements for water conservation plans for municipal use by public water suppliers and includes advanced water conservation strategies beyond TCEQ requirements that mirror the NTMWD plan. This is available online at https://www.ntmwd.com/login/portal/.
- Since 2003, NTMWD has held Water Conservation Workshops for staff of its Member Cities and Customers. These workshops have covered several conservation-related topics, including TCEQ requirements for water conservation and drought contingency plans, advanced water conservation strategies, current NTMWD water conservation efforts, water conservation programs of the cities, current drought status, progress on future water supplies, and related topics. These workshops also provide training and education regarding water use accounting, irrigation evaluations, industrial, commercial, and institutional audits, and other procedures. Additional examples include workshops on Water Loss Audit Training as well as on the TWDB Water Conservation Planning Tool.
- Based on the annual reporting data collected from Member Cities and Customers from 2022, approximately 24% of the District's treated water sales went to supply ICIM users within their service area. To target programs for this customer base, the District hired Plummer Associates, Inc. to create the Industrial, Commercial, Institutional and Multifamily Program. The ICIM program provides NTMWD Member City and Customer staff with the knowledge and tools necessary to identify ICIM customers with high water usage. This program was created to categorize water use data to find outliers and identify areas to concentrate water conservation efforts. This program can help Member Cities and Customers' ICIM water customers develop targeted methods for increasing water efficiency as an alternative to a traditional voluntary approach for water consumption improvement.
- As part of the ICIM program, the District is currently engaging with the Member and Customer Cities to encourage their ICIM customers to participate in Water Efficiency Opportunity Surveys. These surveys encompass a building audit that recommends various water conservation measures that can be implemented to save both money and water. Items addressed include toilet retrofits, urinal retrofits, showerhead retrofits,

lavatory retrofits, non-lavatory faucet retrofits, leak repair, water cooled ice machine retrofit, commercial disposer, food steam, cooling tower efficiency and irrigation system efficiency. As of June 2023, NTMWD has utilized the ICIM program to audit four buildings resulting in an estimated annual water savings of 87.4 million gallons.

- As part of its wastewater system, NTMWD has developed Industrial Pretreatment Programs for the cities of Allen, Forney, Frisco, McKinney, Mesquite, Murphy, Plano, Richardson, Rockwall, Terrell, and Wylie. The pretreatment programs developed by NTMWD are adopted and implemented by the cities, which are also responsible for enforcement of the programs. By reducing allowable volumes of specific pollutants and encouraging pretreatment of industrial wastes, this joint effort by NTMWD and the cities has improved water quality in the region's streams and reservoirs. NTMWD industrial pretreatment personnel are also available to assist cities on request in the review or design of systems to allow industrial recycling and reuse of wastewater. Such systems have reduced water use by some industries, while also reducing wastewater volumes and saving money for the industries.
- NTMWD encourages its Member Cities and Customers to develop and implement Rebate and Bulk Purchasing Programs that help the Member Cities and Customers achieve overall water savings. Further, NTMWD provides technical assistance to those Member Cities and Customers who wish to implement rebate and bulk purchasing programs.

PUBLIC EDUCATION PROGRAM

- Insert water conservation information with water bills. Inserts include material developed by Cash SUD staff and material obtained from the TWDB, the TCEQ, and other sources.
- Encourage local media coverage of water conservation issues and the importance of water conservation.
- Notify local organizations, schools, and civic groups that Cash SUD staff and staff of the NTMWD are available to make presentations on the importance of water conservation and ways to save water.
- Encourage residents to utilize the Water My Yard website and encourage customers to signup to receive weekly watering advice.
- Cash SUD hosts a Campbell scientific ET-weather station as a portion of the Water My Yard network.
- Cash SUD staff assists the residents and customers in setting up their Waterscope smart meter dashboards through Metron.

8.02 REQUIRED CONSERVATION STRATEGIES

The following water conservation strategies are required. These strategies represent minimum measures to be implemented and enforced to promote water conservation and are to remain in effect on a permanent basis.

TCEQ CONSERVATION PLAN REQUIREMENTS

The preceding sections cover the regulatory requirements identified in TAC Title 30, Part 1, Chapter 288, Subchapter B, Rule 288. These rules are included in **Appendix B**.

CONSERVATION COORDINATOR

The designation of a Conservation Coordinator is required by House Bill 1648, effective September 1, 2017 for all retail public water utilities with 3,300 service connections or more. The NTMWD requires that all Member Cities and Customers, regardless of number of connections, appoint a Conservation Coordinator who will serve as the primary point of contact between the entity and the District on conservation matters.

The duties of the Conservation Coordinator are as follows:

- Submit an annual conservation report to NTMWD by March 31. This is referred to as the 'Appendix D Report'. NTMWD will provide a blank workbook for each Member City and Customer to fill out prior to the deadline.
- Submit an adopted water conservation and water resource and emergency management plan by May 1, 2024 (and every five years afterwards). These plans must be submitted to NTMWD, the applicable Regional Water Planning Group, TCEQ and TWDB. The conservation coordinator is also responsible for submitting a copy of the Plan if it is updated after initial adoption and submission.

Cash Special Utility District's Conservation Coordinator is identified below. Cash Special Utility District will notify NTMWD if this changes at any point before the water conservation plan is updated.

Heath McGee 903-883-2695 hmcgee@cashwater.org

WATER CONSERVATION PRICING

Each Member City and Customer must adopt an increasing block rate water structure that is intended to encourage water conservation and to discourage excessive use and waste of water.

Cash Special Utility District's water rate structure is as follows:

Residential Rates

The District has an increasing block rate water structure that is intended to encourage water conservation and discourage excessive use and waste of water. The Districts' water rate structure is as follows:

Residential Rates

Monthly Minimum:	\$37.09
Tier (gal.):	Per 1,000 gallons
0-5,000	\$4.72
5001-10,000	\$4.72
10,001-15,000	\$5.90
15,001-20,000	\$5.90
20,001-50,000	\$7.38
over 50,000	\$9.22

Wholesale Rates

Wholesale rates are calculated each year after the Districts' audit by dividing total water produced by total budget year expenditures times 85%.

Commercial/Industrial Rates

Commercial/Industrial rates should include at least 2 tier, with rates for the 2nd tier at 1.25 to 2.0 times the first tier. Higher water rates for commercial irrigation use are encouraged, but not required.

ORDINANCES, PLUMBING CODES, OR RULES ON WATER-CONSERVING FIXTURES

Cash Special Utility District's plumbing code standards encourages water conservation and meets the minimum statutory requirements. The state has required water-conserving fixtures in new construction and renovations since 1992. The state standards call for flows of no more than 2.5 gallons per minute (gpm) for faucets, 2.5 gpm for showerheads. As of January 1, 2014, the state requires maximum average flow rates of 1.28 gallons per flush (gpf) for toilets and 0.5 gpf for urinals. Similar standards are now required under federal law. These state and

federal standards assure that all new construction and renovations will use water-conserving fixtures.

REUSE AND RECYCLING OF WASTEWATER

NTMWD currently has the largest wastewater reuse program in the state. NTMWD has water rights allowing reuse of up to 71,882 acre-feet per year (64 MGD) of treated wastewater discharges from the Wilson Creek Wastewater Treatment Plant for municipal purposes. Additionally, NTMWD has permitted and is currently constructing the Sister Grove Regional Water Resource Recovery Facility (WRRF) in the Lavon Lake watershed. This facility will have an initial capacity of 16 MGD and an ultimate capacity of 64 MGD.

NTMWD has also developed the East Fork Water Reuse Project which can divert treated wastewater discharges by NTMWD and purchased wastewater return flows from TRA via Main Stem Pump Station. NTMWD also provides treated effluent from its wastewater treatment plants available for direct reuse for landscape irrigation and industrial use.

YEAR-ROUND OUTDOOR WATERING SCHEDULES

A mandatory weekly watering schedule has been gradually gaining acceptance in the region and the state. NTMWD requires all Member Cities and Customers to adhere to a permanent outdoor watering schedule.

- Summer (April 1 October 31) –Spray irrigation with sprinklers or irrigation systems at each service address must be limited to no more than two days per week.
 Additionally, prohibit lawn irrigation watering from 10 a.m. to 6 p.m. Education should be provided that irrigation should only be used when needed, which is often less than twice per week, even in the heat of summer.
- Winter (November 1 March 31) Spray irrigation with sprinklers or irrigation systems at each service address must be limited to no more than one day per week with education that less than once per week (or not at all) is usually adequate.

Additional irrigation may be provided by hand-held hose with shutoff nozzle, use of dedicated irrigation drip zones, and/or soaker hose provided no runoff occurs. Many North Texas horticulturists have endorsed twice-weekly watering as more than sufficient for landscapes in the region, even in the heat of summer.

TIME OF DAY WATERING SCHEDULE

NTMWD requires that during the summer months (April 1 – October 31) under normal conditions, spray irrigation with an irrigation system or sprinkler is only permitted on authorized watering days, before 10 a.m. or after 6 p.m. The primary purpose of this measure is to reduce wind drift and evaporation losses during the active growing season. The time-of-day watering schedule requirement increases watering efficiency by eliminating outdoor irrigation

use when climatic factors negatively impact irrigation system efficiencies. Midday irrigation is not an optimal time to irrigate because evapotranspiration rates are higher, and plants are more susceptible to stress associated with factors such as higher temperatures and lower relative humidity.

IRRIGATION SYSTEM REQUIREMENTS FOR NEW AND COMMERCIAL SYSTEMS

In 2007, the 80th Texas Legislature passed House Bill 1656, Senate Bill 3, and House Bill 4 related to regulating irrigation systems and irrigators by adopting minimum standards and specifications for designing, installing, and operating irrigation systems. The Texas legislation required cities with a population over 20,000 to develop a landscape irrigation program that includes permitting, inspection, and enforcement of water conservation for new irrigation systems.

NTMWD **requires** all Member Cities and Customers adhere to a minimum set of irrigation standards:

- 1) Require that all new irrigation systems be in compliance with state design and installation regulations (Texas Administrative Code Title 30, Chapter 344).
- Require operational rain and freeze sensors and/or ET or Smart controllers on all new irrigation systems. Rain and freeze sensors and/or ET or Smart controllers must be properly maintained to function properly.
- 3) Require that irrigation systems be inspected at the same time as initial backflow preventer inspection.
- 4) Require the owner of a regulated irrigation property to obtain an evaluation of any permanently installed irrigation system on a yearly basis. The irrigation evaluation shall be conducted by a licensed irrigator in the state of Texas and be submitted to the local water provider (i.e., city, water supply corporation).

Water Efficient Landscape Requirements:

- All turf grasses installed on residential single-family or residential multi-family after January 1, 2025, must be functional/non-ornamental and have summer dormancy qualities.
- 2. Dedicatory Instruments.
 - a. A dedicatory instrument may not require the installation of an irrigation system.
 - b. A dedicatory instrument may not require turfgrass to be planted if there is a

more water-efficient landscape option the property owner wishes to install. A dedicatory instrument may not require turfgrass to be irrigated or kept green during periods of extreme temperatures or drought.

WATER WASTE PROVISIONS

NTMWD requires all Member Cities and Customers prohibit activities that waste water. The main purpose of a water waste ordinance is to provide for a means to enforce that water waste is prevented during lawn and landscape irrigation, that water resources are conserved for their most beneficial and vital uses, and that public health is protected. It provides a defined enforcement mechanism for exceptional neglect related to the proper maintenance and efficient use of water fixtures, pipes, and irrigation systems. The ordinance can provide additional assistance or enforcement actions if no corrective action has been taken after a certain number of correspondences.

NTMWD requires that the following water waste ordinance offenses include:

- 1) The use of irrigation systems that water impervious surfaces. (Wind-driven water drift will be taken into consideration.)
- 2) Outdoor watering during precipitation or freeze events.
- 3) The use of poorly maintained sprinkler systems that waste water.
- 4) Excess water runoff or other obvious waste.
- 5) Overseeding, sodding, sprigging, broadcasting or plugging with cool season grasses or watering cool season grasses, except for golf courses and athletic fields.
- 6) The use of potable water to fill or refill residential, amenity, and any other natural or manmade ponds. A pond is considered to be a still body of water with a surface area of 500 square feet or more. This does not include recreational swimming pools.
- Non-commercial car washing that does not use a water hose with an automatic shutoff valve.
- 8) Hotels and motels that do not offer a linen reuse water conservation option to customers.
- Restaurants, bars, and other commercial food or beverage establishments that provide drinking water to customers unless a specific request is made by the customer for drinking water.

8.03 ADDITIONAL CONSERVATION STRATEGIES

USE OF ET-BASED WEEKLY WATERING ADVICE/RECOMMENDATIONS

NTMWD requires that Member Cities and Customers adhere to a year-round outdoor watering schedule. However, this conservation practice can be improved with the use of ET-based weekly watering advice and recommendations. Landscapes frequently require less watering than the year-round water schedule allows. This measure can be particularly useful for entities with a significant percentage of customers using automated landscape irrigation systems.

Water providers in the Dallas-Fort Worth (DFW) area (including NTMWD) sponsor weather stations to collect daily weather data and provide the most accurate watering recommendations. Many cities in the DFW area can already take advantage of these ET-based recommendations and incorporate them into their water conservation programs, at no cost to the city. Examples of such a service are shown below.

- Water My Yard An online platform where homeowners can sign up to receive weekly watering recommendations based on their location and a few specifications about their sprinkler system. Users can then choose to accept the recommendations by email, text, or both. Recommendations are available for select cities in Collin, Dallas, Denton, Fannin, Hunt, Kaufman, and Rockwall Counties. Sponsored by NTMWD and Texas A&M AgriLife Extension Service (WaterMyYard.org).
- Water Is Awesome Weekly Watering Advice Weekly watering recommendations for most of North Texas based on data from weather stations scattered throughout the DFW area. The recommendations are distributed by email and text every week and are provided in inches of water needed and the number of minutes necessary to apply that amount of water for spray, rotor, and multi-stream sprinklers. Advice service is available for all of North Central Texas and sponsored by DWU and TRWD. (https://waterisawesome.com/weekly-watering-advice).
- WaterWise Newsletter and Hotline The City of Frisco (Frisco) provides weekly lawn watering advice on the city's website and through the WaterWise Newsletter distributed to subscribers every Monday. Frisco also has a "Weekly Watering Advice Hotline" you can into weekly to get this information. Frisco has a weather station that is used to determine how much water is needed each particular week.

Providing evapotranspiration (ET)-based weekly watering recommendations can reduce the amount of water applied for outdoor watering if customers follow the guidance. A drawback with this BMP is the adoption rate. Since these recommendations may change every week, it requires customers to adjust their controllers more often.

It is important to note that at a minimum, Member Cities and Customers must adhere to the year-round outdoor watering schedule set by NTMWD.

4 military and a subscription of the subscr

网络教育教育会议教育会社会主义

, si materiali con el la Bartin Ligera de Barrine en della esperi sena sul su sona e conserve agla a sel y aj esta de la región d'accese a d'accese agl^{e de C}D qui el de consta le signa de conserve tra de statemente a materia de seu de la prista de

der an and in een weeten on eens breek der op op der eensekste en op op eense eensen op eense variet ookkomstagete eenstette persigte det as were te oor grochiek teter eenstetike en de eense eense op ook o regeter ookkak mense too, eensetsteel op in groot op beken.

വ പട്ടിവാന് അന്ന മനും പന്നാം പന്നുമാനമാന് പംപം പടംപങ്ങിന്റെ

e and and a state of a signal of a state of a state of a

2024 Water Resource and Emergency Management Plan

Under Texas Water Code Chapter 11 and Title 30 Texas Administrative Code Chapter 288, Retail, Irrigation and Wholesale Public Water Suppliers are required to develop, implement and submit updated Drought Contingency Plans to TCEQ every five years.

1.00 INTRODUCTION

Cash Special Utility District is a Customer of the North Texas Municipal Water District (NTMWD). This Plan was developed following TCEQ guidelines and requirements governing the development of drought contingency plans.

The goal of the water resource and emergency management plan is to prepare for potential water shortages and to preserve water for essential uses and the protection of public health. The objectives to achieve this goal are as follows:

- To save water during droughts, water shortages, and emergencies.
- To save water for domestic use, sanitation, and fire protection.
- To protect and preserve public health, welfare, and safety.
- To reduce the adverse impacts of shortages.
- To reduce the adverse impacts of emergency water supply conditions.

Note: NTMWD refers to their drought contingency plan (DCP) as the water resource and emergency management plan (WREMP) and should be considered synonymous with a DCP.

1.01 MINIMUM REGULATORY REQUIREMENTS

A drought contingency plan is defined as "a strategy or combination of strategies for temporary supply and demand management responses to temporary and potentially recurring water supply shortages and other water supply emergencies". Recognizing the need for efficient use of existing water supplies, TCEQ has developed guidelines and requirements governing the development of water conservation and drought contingency plans.

The minimum TCEQ requirements and where they are addressed within this document are described in **Appendix B.**

2.00 IMPLEMENTATION AND ENFORCEMENT

2.01 PROVISIONS TO INFORM THE PUBLIC AND OPPORTUNITY FOR INPUT

Cash Special Utility District provided opportunity for public input in the development of this Plan by the following means:

• Providing written notice of the proposed Plan and the opportunity to comment on the Plan by newspaper and posted notice.

- Posting the draft Plan on the community website and/or social media.
- Providing the draft Plan to anyone requesting a copy.
- Holding a public meeting regarding the Plan on 4/11/2024 Public notice of this meeting was provided on the community website and in local newspapers.
- Approving the Plan at a public Board meeting on 4/22/2024. Public notices of this meeting were provided on the community website and live audio was available during the meeting.

2.02 PROGRAM FOR CONTINUING PUBLIC EDUCATION AND INFORMATION

Cash Special Utility District informs and educates the public about the Plan by the following means:

- Preparing a bulletin describing the plan and making it available at City Hall and/or other appropriate locations.
- Including information and making the Plan available to the public through the community website and/or social media.
- Notifying local organizations, schools, and civic groups that utility staff are available to make presentations on the Plan (usually in conjunction with presentations on water conservation programs).
- At any time that the Plan is activated or changes, Cash Special Utility District will notify local media of the issues, the water resource management stage (if applicable), and the specific actions required of the public. The information will also be publicized on the community website and/or social media. Billing inserts will also be used as appropriate.

2.03 COORDINATION WITH THE REGIONAL WATER PLANNING GROUPS AND NTMWD

Appendix F of this Plan includes copies of letters sent to the Chairs of the appropriate regional water planning groups as well as NTMWD.

2.04 INITIATION AND TERMINATION OF WATER RESOURCE MANAGEMENT STATGES

INITITATION OF A WATER RESOURCE MANAGEMENT STAGE

2024 Water Resource and Emergency Management Plan

Cash Special Utility District

The General Manager may order the implementation of a water resource management stage when one or more of the trigger conditions for that stage is met.

- NTMWD has initiated a water resource management stage. (Stages imposed by NTMWD action *must* be initiated by Member Cities and Customers.)
- Cash S.U.D. may implement restrictions at any time as required due to emergencies experienced with the water system operations when storage of water for pumping capacity is restricted such that normal demand cannot be met.
- Cash S.U.D. may implement restrictions at any time if the Texas State Governor has issued a drought disaster declaration for Collin, Rockwall, or the neighboring counties.

The following actions will be taken when a water resource management stage is initiated:

- The public will be notified through local media and the supplier's website.
- Wholesale customers and NTMWD will be notified by email that provides details of the reasons for initiation of the water resource management stage.
- If any mandatory provisions of the Plan are activated, Cash Special Utility District will notify TCEQ and the NTMWD Executive Director within five business days. Instructions to report drought contingency plan water use restrictions to TCEQ is available online at https://www.tceq.texas.gov/drinkingwater/homeland_security/security_pws.

TERMINATION OF A WATER RESOURCE MANAGEMENT STAGE

Water resource management stages initiated by NTMWD may be terminated after NTMWD has terminated the stage. For stages initiated by the General Manager, they may order the termination of a water resource management stage when the conditions for termination are met or at their discretion.

The following actions will be taken when a water resource management stage is terminated:

- The public will be notified through local media and the supplier's website.
- Wholesale customers and NTMWD will be notified by email.
- If any mandatory provisions of the Plan that have been activated are terminated, Cash Special Utility District will notify TCEQ Executive Director and the NTMWD Executive Director within five business days. Instructions to report drought contingency plan

water use restrictions to TCEQ is available online at https://www.tceq.texas.gov/drinkingwater/homeland_security/security_pws.

The General Manager may decide not to order the termination of a water resource management stage even though the conditions for termination of the stage are met. Factors which could influence such a decision include, but are not limited to, the time of the year, weather conditions, or the anticipation of potentially changed conditions that warrant the continuation of the water resource management stage. The reason for this decision should be documented.

2.05 PROCEDURE FOR GRANTING VARIANCES TO THE PLAN

The General Manager may grant temporary variances for existing water uses otherwise prohibited under this Plan if one or more of the following conditions are met:

- Failure to grant such a variance would cause an emergency condition adversely
 affecting health, sanitation, or fire safety for the public or the person or entity
 requesting the variance.
- Compliance with this Plan cannot be accomplished due to technical or other limitations.
- Alternative methods that achieve the same level of reduction in water use can be implemented.

Variances shall be granted or denied at the discretion of the General Manager. All petitions for variances should be in writing and should include the following information:

- Name and address of the petitioners.
- Purpose of water use.
- Specific provisions from which relief is requested.
- Detailed statement of the adverse effect of the provision from which relief is requested.
- Description of the relief requested.
- Period of time for which the variance is sought.
- Alternative measures that will be taken to reduce water use and the level of water use reduction.
- Other pertinent information.

2.06 PROCEDURES FOR ENFORCING MANDATORY WATER USE RESTRICTIONS

Mandatory water use restrictions may be imposed in Stage 1, Stage 2 and Stage 3.

2.07 REVIEW AND UPDATE OF WATER RESOURCE AND EMERGENCY MANAGEMENT PLAN

As required by TCEQ rules, Cash Special Utility District must review their respective Plan every five years. The plan will be updated as appropriate based on new or updated information.

3.00 WATER RESOURCE AND EMERGENCY MANAGEMENT PLAN

Initiation and termination criteria for water management stages include general, demand, supply, and emergency criteria. One of the major indicators of approaching or ongoing drought conditions is NTMWD's combined reservoir storage, defined as storage at Lavon Lake plus storage in Bois d'Arc Lake. Percent storage is determined by dividing the current storage by the total conservation storage when the lakes are full. **Table 1** summarizes the water management stages by triggers based on percent combined storage and associated demand reduction goals and outdoor watering restrictions. The following sections go into more detail on the three water management stages.

TCEQ requires notification when mandatory restrictions are placed on a customer. NTMWD must notify TCEQ when they impose mandatory restrictions on Member Cities and Customers. Member Cities and Customers must likewise notify TCEQ when they impose mandatory restrictions on their customers (wholesale or retail). Measures that impose mandatory requirements on customers are denoted with **"requires notification to TCEQ"**.

NTMWD and the utilities must notify TCEQ within five business days if these measures are implemented (<u>https://www.tceq.texas.gov/response/drought/drought-and-public-water-systems</u>).

2024 Water Resource and Emergency Management Plan

Cash Special Utility District

Drought Stage		April to October	November to March	Demand	Outdoor Watering	
		Percent Combined Storage		Reduction Goal	Restrictions	
Stage	Initiation	70%	60%	2%	2X per week (Apr-Oct)	
1	Termination	75%	65%		1X per week (Nov-Mar)	
Stage	Initiation	55%	45%	5%	- 5%	1X per week (Apr-Oct)
2	Termination	70%	60%			1X every other week (Nov-Mar)
Stage	Initiation	30%	20%	30%	- 30%	No outdoor watering
3	Termination	55%	45%			No outdoor watering

Table 2: Water Management Plan Stages Summary

3.01 WATER RESOURCE MANAGEMENT - STAGE 1

INITIATION AND TERMINATION CRITERIA FOR STAGE 1

NTMWD has initiated Stage 1, which may be initiated when one or more of the following criteria is met:

General Criteria

- The Executive Director, with the concurrence of the NTMWD Board of Directors, finds that conditions warrant the declaration of Stage 1.
- One or more source(s) is interrupted, unavailable, or limited due to contamination, invasive species, equipment failure or other cause.
- The water supply system is unable to deliver needed supplies due to the failure or damage of major water system components.
- Part of the system has a shortage of supply or damage to equipment. (NTMWD may implement measures for only that portion of the system impacted.)
- A portion of the service area is experiencing an extreme weather event or power grid/supply disruptions.
- Demand Criteria
 - Water demand has exceeded or is expected to exceed 90% of maximum sustainable production or delivery capacity for an extended period.

- Supply Criteria
 - The combined storage in Lavon and Bois d'Arc Lake, as published by the TWDB, is less than:
 - 70% of the combined conservation pool capacity during any of the months of April through October
 - 60% of the combined conservation pool capacity during any of the months of November through March
 - The Sabine River Authority (SRA) has indicated that its Upper Basin water supplies used by NTMWD (Lake Tawakoni and/or Lake Fork) are in a Stage 1 drought.
 - NTMWD is concerned that Lake Texoma, Jim Chapman Lake, the East Fork Water Reuse Project, Main Stem Pump Station, and/or some other NTMWD water source may be limited in availability within the next six months.

Stage 1 may terminate when one or more of the following criteria is met:

- General Criteria
 - The Executive Director, with the concurrence of the NTMWD Board of Directors, finds that conditions warrant the termination of Stage 1.
 - The circumstances that caused the initiation of Stage 1 no longer prevail.
- Supply Criteria
 - The combined storage in Lavon and Bois d'Arc Lakes, as published by the TWDB, is greater than:
 - 75% of the combined conservation pool capacity during any of the months of April through October
 - 65% of the combined conservation pool capacity during any of the months of November through March

GOAL FOR USE REDUCTION UNDER STAGE 1

The goal for water use reduction under Stage 1 is an annual reduction of 2% in the use that would have occurred in the absence of water management measures. Because discretionary water use is highly concentrated in the summer months, savings should be higher than 5% in summer to achieve an annual savings goal of 2%. If circumstances warrant, the Executive Director can set a goal for greater or less water use reduction.

WATER MANAGEMENT MEASURES AVAILABLE UNDER STAGE 1

The actions listed below are provided as potential measures to reduce water demand. NTMWD may choose to implement any or all of the available restrictions in Stage 1.

- Requires notification to TCEQ by NTMWD. Require Member Cities and Customers (including indirect Customers) to initiate Stage 1 restrictions in their respective, independently adopted water resource management plans.
- Continue actions described in the water conservation plan.
- Increase enforcement of landscape watering restrictions from the water conservation plan.
- Initiate engineering studies to evaluate alternative actions that can be implemented if conditions worsen.
- Accelerate public education efforts on ways to reduce water use.
- Halt non-essential NTMWD water use.
- Encourage the public to wait until the current drought or water emergency situation has passed before establishing new landscaping.
- Encourage all users to reduce the frequency of draining and refilling swimming pools.
- Requires notification to TCEQ by Member Cities and Customers and/or NTMWD. Initiate a rate surcharge for all water use over a certain level.
- Requires notification to TCEQ by Member Cities and Customers. Parks, golf courses, and athletic fields using potable water for landscape watering are required to meet the same reduction goals and measures outlined in this stage. As an exception, golf course greens and tee boxes may be hand watered as needed.

3.02 WATER RESOURCE MANAGEMENT - STAGE 2

INITIATION AND TERMINATION CRITERIA FOR STAGE 2

NTMWD has initiated Stage 2, which may be initiated due to one or more of the following criteria is met:

- General Criteria
 - The Executive Director, with the concurrence of the NTMWD Board of Directors, finds that conditions warrant the declaration of Stage 2.

2024 Water Resource and Emergency Management Plan

Cash Special Utility District

- One or more supply source(s) is interrupted, unavailable, or limited due to contamination, invasive species, equipment failure or other cause.
- The water supply system is unable to deliver needed supplies due to the failure or damage of major water system components.
- Part of the system has a shortage of supply or damage to equipment. (NTMWD may implement measures for only that portion of the system impacted.)
- A portion of the service area is experiencing an extreme weather event or power grid/supply disruptions.
- Demand Criteria
 - Water demand has exceeded or is expected to exceed 95% of maximum sustainable production or delivery capacity for an extended period.

Supply Criteria

- The combined storage in Lavon and Bois d'Arc Lake, as published by the TWDB, is less than
 - 55% of the combined conservation pool capacity during any of the months of April through October
 - 45% of the combined conservation pool capacity during any of the months of November through March
- SRA has indicated that its Upper Basin water supplies used by NTMWD (Lake Tawakoni and/or Lake Fork) are in a Stage 2 drought.
- NTMWD is concerned that Lake Texoma, Jim Chapman Lake, the East Fork Water Reuse Project, the Main Stem Pump Station, and/or some other NTMWD water source may be limited in availability within the next three months.

Stage 2 may terminate when one or more of the following criteria is met:

- General Criteria
 - The Executive Director, with the concurrence of the NTMWD Board of Directors, finds that conditions warrant the termination of Stage 2.
 - The circumstances that caused the initiation of Stage 2 no longer prevail.
- Supply Criteria
 - The combined storage in Lavon and Bois d'Arc Lake, as published by the TWDB, is greater than

Cash Special Utility District

- 70% of the combined conservation pool capacity during any of the months of April through October
- 60% of the combined conservation pool capacity during any of the months of November through March

GOAL FOR USE REDUCTION UNDER STAGE 2

The goal for water use reduction under Stage 2 is an annual reduction of 5% in the use that would have occurred in the absence of water resource management measures. Because discretionary water use is highly concentrated in the summer months, savings should be higher than 5% in summer to achieve an annual savings goal of 5%. If circumstances warrant, the **Executive Director can set a goal for greater or less water use reduction**.

WATER MANAGEMENT MEASURES AVAILABLE UNDER STAGE 2

The actions listed below are provided as potential measures to reduce water demand. NTMWD may choose to implement any or all of the available restrictions in Stage 2.

- Continue or initiate any actions available under the water conservation plan and Stage 1.
- Implement viable alternative water supply strategies.
- Requires notification to TCEQ by NTMWD. Require Member Cities and Customers (including indirect Customers) to initiate Stage 2 restrictions in their respective, independently adopted water resource management plans.
- Requires notification to TCEQ by NTMWD and/or Member Cities and Customers. Limit landscape watering with sprinklers or irrigation systems at each service address to once per week on designated days between April 1 and October 31. Limit landscape watering with sprinklers or irrigation systems at each service address to once every other week on designated days between November 1 and March 31. Exceptions are as follows:
 - New construction may be watered as necessary for 30 days from the installation of new landscape features.
 - Foundation watering (within 2 feet), watering of new plantings (first year) of shrubs, and watering of trees (within a 10-foot radius of its trunk) for up to two hours on any day by a hand-held hose, a soaker hose, or a dedicated zone using a drip irrigation system, provided no runoff occurs.
 - Athletic fields may be watered twice per week.

2024 Water Resource and Emergency Management Plan

Cash Special Utility District

- Locations using alternative sources of water supply only for irrigation may irrigate without day-of-the-week restrictions provided proper signage is employed to notify the public of the alternative water source(s) being used. However, irrigation using alternative sources of supply is subject to all other restrictions applicable to this stage. If the alternative supply source is a well, proper proof of well registration with your local water supplier (e.g., city, water supply corporation) is required. Other sources of water supply may not include imported treated water.
- An exemption is for drip irrigation systems from the designated outdoor water use day limited to no more than one day per week. Drip irrigation systems are, however, subject to all other restrictions applicable under this stage.
- Requires notification to TCEQ by Member Cities and Customers. Prohibit overseeding, sodding, sprigging, broadcasting or plugging with or watering, except for golf courses and athletic fields.
- Requires notification to TCEQ by NTMWD. Institute a mandated reduction in water deliveries to all Member Cities and Customers. Such a reduction will be distributed as required by Texas Water Code Section 11.039 (Appendix E).
- Requires notification to TCEQ by Member Cities and Customers and/or NTMWD. Initiate a rate surcharge for all water use over a certain level.
- Requires notification to TCEQ by Member Cities and Customers. Parks and golf courses using potable water for landscape watering are required to meet the same reduction goals and measures outlined in this stage. As an exception, golf course greens and tee boxes may be hand watered as needed.

3.03 WATER RESOURCE MANAGEMENT - STAGE 3

INITIATION AND TERMINATION CRITERIA FOR STAGE 3

NTMWD has initiated Stage 3, which may be initiated due to one or more of the following criteria is met:

- General Criteria
 - The Executive Director, with the concurrence of the NTMWD Board of Directors, finds that conditions warrant the declaration of Stage 3.
 - One or more supply source(s) is interrupted, unavailable, or limited due to contamination, invasive species, equipment failure, or other cause.

Cash Special Utility District

- The water supply system is unable to deliver needed supplies due to the failure or damage of major water system components.
- Part of the system has a shortage of supply or damage to equipment. (NTMWD may implement measures for only that portion of the system impacted.)
- A portion of the service area is experiencing an extreme weather event or power grid/supply disruptions.

Demand Criteria

 Water demand has exceeded or is expected to exceed maximum sustainable production or delivery capacity for an extended period.

Supply Criteria

- The combined storage in Lavon and Bois d'Arc Lake, as published by the TWDB, is less than
 - 30% of the combined conservation pool capacity during any of the months of April through October
 - 20% of the combined conservation pool capacity during any of the months of November through March
- SRA has indicated that its Upper Basin water supplies used by NTMWD (Lake Tawakoni and/or Lake Fork) are in a drought and have significantly reduced supplies available to NTMWD.
- The supply from Lake Texoma, Jim Chapman Lake, the East Fork Water Reuse Project, the Main Stem Pump Station, and/or some other NTMWD water source has become limited in availability.

Stage 3 may terminate when one or more of the following criteria is met:

- General Criteria
 - The Executive Director, with the concurrence of the NTMWD Board of Directors, finds that conditions warrant the termination of Stage 3.
 - Other circumstances that caused the initiation of Stage 3 no longer prevail.

Supply Criteria

• The combined storage in Lavon and Bois d'Arc Lake, as published by the TWDB, is greater than:

2024 Water Resource and Emergency Management Plan

Cash Special Utility District

- 55% of the combined conservation pool capacity during any of the months of April through October
- 45% of the combined conservation pool capacity during any of the months of November through March

GOAL FOR USE REDUCTION UNDER STAGE 3

The goal for water use reduction under Stage 3 is an annual reduction of 30% in the use that would have occurred in the absence of water resource management measures, or the goal for water use reduction is whatever reduction is necessary. Because discretionary water use is highly concentrated in the summer months, savings should be higher than 30% in summer to achieve an annual savings goal of 30%. If circumstances warrant, the Executive Director can set a goal for greater or less water use reduction.

WATER MANAGEMENT MEASURES AVAILABLE UNDER STAGE 3

The actions listed below are provided as potential measures to reduce water demand. NTMWD may choose to implement any or all of the available restrictions in Stage 3.

- Continue or initiate any actions available under the water conservation plan and Stages 1 and 2.
- Implement viable alternative water supply strategies.
- Requires notification to TCEQ by NTMWD. Require Member Cities and Customers (including indirect Customers) to initiate Stage 3 restrictions in their respective, independently adopted water resource management plans.
- Requires notification to TCEQ by Member Cities and Customers. Initiate mandatory water use restrictions as follows:
 - Hosing and washing of paved areas, buildings, structures, windows or other surfaces is prohibited except by variance and performed by a professional service using high efficiency equipment.
 - Prohibit operation of ornamental fountains or ponds that use potable water except where supporting aquatic life.
- Requires notification to TCEQ by Member Cities and Customers. Prohibit new sod, overseeding, sodding, sprigging, broadcasting or plugging with or watering.
- Requires notification to TCEQ by Member Cities and Customers. Prohibit the use of potable water for the irrigation of new landscape.

Cash Special Utility District

- Requires notification to TCEQ by NTMWD and/or Member Cities and Customers. Prohibit all commercial and residential landscape watering, except foundations (within 2 feet) and trees (within a 10-foot radius of its trunk) may be watered for two hours one day per week with a hand-held hose, a soaker hose, or a dedicated zone using a drip irrigation system provided no runoff occurs. Drip irrigation systems are <u>not</u> exempt from this requirement.
- Requires notification to TCEQ by Member Cities and Customers. Prohibit washing of vehicles except at a commercial vehicle wash facility.
- Requires notification to TCEQ by Member Cities and Customers. Landscape watering
 of parks, golf courses, and athletic fields with potable water is prohibited. As an
 exception, golf course greens and tee boxes may be hand watered as needed.
 Variances may be granted by the water provider under special circumstances.
- Requires notification to TCEQ by Member Cities and Customers. Prohibit the filling, draining, and/or refilling of existing swimming pools, wading pools, Jacuzzi and hot tubs except to maintain structural integrity, proper operation and maintenance or to alleviate a public safety risk. Existing pools may add water to replace losses from normal use and evaporation. Permitting of new swimming pools, wading pools, Jacuzzi and hot tubs is prohibited.
- Requires notification to TCEQ by Member Cities and Customers. Prohibit the operation of interactive water features such as water sprays, dancing water jets, waterfalls, dumping buckets, shooting water cannons, inflatable pools, temporary splash toys or pools, slip-n-slides, or splash pads that are maintained for recreation.
- Requires notification to TCEQ by Member Cities and Customers. Require all commercial water users to reduce water use by a set percentage.
- Requires notification to TCEQ by NTMWD. Institute a mandated reduction in deliveries to all Member Cities and Customers. Such a reduction will be distributed as required by Texas Water Code Section 11.039.
- Requires notification to TCEQ by NTMWD and/or Member Cities and Customers. Initiate a rate surcharge over normal rates for all water use or for water use over a certain level

Appendix A List of References

The following appendix contains a list of references used throughout the plans.

APPENDIX A

LIST OF REFERENCES

- 1. Texas Commission on Environmental Quality Water Conservation Implementation Report. https://www.tceg.texas.gov/assets/public/permitting/forms/20645.pdf
- Title 30 of the Texas Administrative Code, Part 1, Chapter 288, Subchapter A, Rules 288.1 and 288.5, and Subchapter B, Rule 288.22, downloaded from http://texreg.sos.state.tx.us/public/readtac\$ext.ViewTAC?tac_view=4&ti=30&pt=1&ch=288, April 2023.
- Water Conservation Implementation Task Force: "Texas Water Development Board Report 362, Water Conservation Best Management Practices Guide," prepared for the Texas Water Development Board, Austin, November 2004.
- Texas Water Development Board, Texas Commission on Environmental Quality, Water Conservation Advisory Council: Guidance and Methodology for Reporting on Water Conservation and Water Use, December 2012
- Freese and Nichols, Inc.: Model Water Conservation Plan for NTMWD Members Cities and Customers, prepared for the North Texas Municipal Water District, Fort Worth, January 2019.
- Freese and Nichols, Inc.: Model Water Resource and Emergency Management Plan for NTMWD Members Cities and Customers, prepared for the North Texas Municipal Water District, Fort Worth, January 2019.
- Freese and Nichols Inc, Alan Plummer Associates, Inc., CP & Y Inc., Cooksey Communications. "2021 Region C Water Plan"

Appendix B

Texas Administrative Code Title 30 Chapter 288

The following appendix contains the Texas Administrative Code that regulates both water conservation and drought contingency plans. Prior to the code, a summary is given that outlines where each requirement is fulfilled within the plans.

APPENDIX B

TEXAS ADMINISTRATIVE CODE TITLE 30 CHAPTER 288

TCEQ rules governing development of water conservation plans are contained in Title 30, Chapter 288, Subchapter A of the Texas Administrative Code, which is included in this Appendix for reference.

The water conservation plan elements required by TCEQ water conservation rules that are covered in this water conservation plan are listed below.

Minimum Conservation Plan Requirements for Public Water Suppliers

- 288.2(a)(1)(A) Utility Profile Section 2
- 288.2(a)(1)(B) Record Management System Section 4
- 288.2(a)(1)(C) Specific, Quantified Goals Section 3
- 288.2(a)(1)(D) Accurate Metering Section 4
- 288.2(a)(1)(E) Universal Metering Section 4
- 288.2(a)(1)(F) Determination and Control of Water Loss Section 4
- 288.2(a)(1)(G) Public Education and Information Program Section 8
- 288.2(a)(1)(H) Non-Promotional Water Rate Structure Section 8
- 288.2(a)(1)(I) Reservoir System Operation Plan Section 6
- 288.2(a)(1)(J) Means of Implementation and Enforcement Section 7
- 288.2(a)(1)(K) Coordination with Regional Water Planning Group Section 7
- 288.2(c) Review and Update of Plan Section 7

Additional Requirements for Public Water Suppliers (Population over 5,000)

- 288.2(a)(2)(A) Leak Detection, Repair, and Water Loss Accounting Section 4
- 288.2(a)(2)(B) Requirement for Water Conservation Plans by Wholesale Customers Section 5

TITLE 30	ENVIRONMENTAL QUALITY
PART 1	TEXAS COMMISSION ON ENVIRONMENTAL QUALITY
CHAPTER 288	WATER CONSERVATION PLANS, DROUGHT CONTINGENCY PLANS, GUIDELINES AND REQUIREMENTS
SUBCHAPTER A	WATER CONSERVATION PLANS
RULE §288.1	Definitions

The following words and terms, when used in this chapter, shall have the following meanings, unless the context clearly indicates otherwise.

(1) Agricultural or Agriculture--Any of the following activities:

(A) cultivating the soil to produce crops for human food, animal feed, or planting seed or for the production of fibers;

(B) the practice of floriculture, viticulture, silviculture, and horticulture, including the cultivation of plants in containers or non-soil media by a nursery grower;

(C) raising, feeding, or keeping animals for breeding purposes or for the production of food or fiber, leather, pelts, or other tangible products having a commercial value;

(D) raising or keeping equine animals;

(E) wildlife management; and

(F) planting cover crops, including cover crops cultivated for transplantation, or leaving land idle for the purpose of participating in any governmental program or normal crop or livestock rotation procedure.

(2) Agricultural use--Any use or activity involving agriculture, including irrigation.

(3) Best management practices--Voluntary efficiency measures that save a quantifiable amount of water, either directly or indirectly, and that can be implemented within a specific time frame.

(4) Conservation--Those practices, techniques, and technologies that reduce the consumption of water, reduce the loss or waste of water, improve the efficiency in the use of water, or increase the recycling and reuse of water so that a water supply is made available for future or alternative uses. (5) Commercial use--The use of water by a place of business, such as a hotel, restaurant, or office building. This does not include multi-family residences or agricultural, industrial, or institutional users.

(6) Drought contingency plan--A strategy or combination of strategies for temporary supply and demand management responses to temporary and potentially recurring water supply shortages and other water supply emergencies. A drought contingency plan may be a separate document identified as such or may be contained within another water management document(s).

(7) Industrial use--The use of water in processes designed to convert materials of a lower order of value into forms having greater usability and commercial value, and the development of power by means other than hydroelectric, but does not include agricultural use.

(8) Institutional use--The use of water by an establishment dedicated to public service, such as a school, university, church, hospital, nursing home, prison or government facility. All facilities dedicated to public service are considered institutional regardless of ownership.

(9) Irrigation--The agricultural use of water for the irrigation of crops, trees, and pastureland, including, but not limited to, golf courses and parks which do not receive water from a public water supplier.

(10) Irrigation water use efficiency--The percentage of that amount of irrigation water which is beneficially used by agriculture crops or other vegetation relative to the amount of water diverted from the source(s) of supply. Beneficial uses of water for irrigation purposes include, but are not limited to, evapotranspiration needs for vegetative maintenance and growth, salinity management, and leaching requirements associated with irrigation.

(11) Mining use--The use of water for mining processes including hydraulic use, drilling, washing sand and gravel, and oil field re-pressuring.

(12) Municipal use--The use of potable water provided by a public water supplier as well as the use of sewage effluent for residential, commercial, industrial, agricultural, institutional, and wholesale uses.

(13) Nursery grower--A person engaged in the practice of floriculture, viticulture, silviculture, and horticulture, including the cultivation of plants in containers or nonsoil media, who grows more than 50% of the products that the person either sells or leases, regardless of the variety sold, leased, or grown. For the purpose of this definition, grow means the actual cultivation or propagation of the product beyond the mere holding or maintaining of the item prior to sale or lease, and typically includes activities associated with the production or multiplying of stock such as the development of new plants from cuttings, grafts, plugs, or seedlings.

(14) Pollution--The alteration of the physical, thermal, chemical, or biological quality of, or the contamination of, any water in the state that renders the water harmful, detrimental, or injurious to humans, animal life, vegetation, or property, or to the public health, safety, or welfare, or impairs the usefulness or the public enjoyment of the water for any lawful or reasonable purpose.

(15) Public water supplier--An individual or entity that supplies water to the public for human consumption.

(16) Regional water planning group--A group established by the Texas Water Development Board to prepare a regional water plan under Texas Water Code §16.053.

(17) Residential gallons per capita per day--The total gallons sold for residential use by a public water supplier divided by the residential population served and then divided by the number of days in the year.

(18) Residential use--The use of water that is billed to single and multi-family residences, which applies to indoor and outdoor uses.

(19) Retail public water supplier--An individual or entity that for compensation supplies water to the public for human consumption. The term does not include an individual or entity that supplies water to itself or its employees or tenants when that water is not resold to or used by others.

(20) Reuse--The authorized use for one or more beneficial purposes of use of water that remains unconsumed after the water is used for the original purpose of use and before that water is either disposed of or discharged or otherwise allowed to flow into a watercourse, lake, or other body of state-owned water.

(21) Total use--The volume of raw or potable water provided by a public water supplier to billed customer sectors or nonrevenue uses and the volume lost during conveyance, treatment, or transmission of that water.

(22) Total gallons per capita per day (GPCD)--The total amount of water diverted and/or pumped for potable use divided by the total permanent population divided by the days of the year. Diversion volumes of reuse as defined in this chapter shall be credited against total diversion volumes for the purposes of calculating GPCD for targets and goals.

(23) Water conservation coordinator--The person designated by a retail public water supplier that is responsible for implementing a water conservation plan.

(24) Water conservation plan--A strategy or combination of strategies for reducing the volume of water withdrawn from a water supply source, for reducing the loss or waste of water, for maintaining or improving the efficiency in the use of water, for increasing the

recycling and reuse of water, and for preventing the pollution of water. A water conservation plan may be a separate document identified as such or may be contained within another water management document(s).

(25) Wholesale public water supplier--An individual or entity that for compensation supplies water to another for resale to the public for human consumption. The term does not include an individual or entity that supplies water to itself or its employees or tenants as an incident of that employee service or tenancy when that water is not resold to or used by others, or an individual or entity that conveys water to another individual or entity, but does not own the right to the water which is conveyed, whether or not for a delivery fee.

(26) Wholesale use--Water sold from one entity or public water supplier to other retail water purveyors for resale to individual customers.

Source Note: The provisions of this §288.1 adopted to be effective May 3, 1993, 18 TexReg 2558; amended to be effective February 21, 1999, 24 TexReg 949; amended to be effective April 27, 2000, 25 TexReg 3544; amended to be effective August 15, 2002, 27 TexReg 7146; amended to be effective October 7, 2004, 29 TexReg 9384; amended to be effective January 10, 2008, 33 TexReg 193; amended to be effective December 6, 2012, 37 TexReg 9515; amended to be effective August 16, 2018, 43 TexReg 5218

TITLE 30	ENVIRONMENTAL QUALITY			
PART 1	TEXAS COMMISSION ON ENVIRONMENTAL QUALITY			
CHAPTER 288	WATER CONSERVATION PLANS, DROUGHT CONTINGENCY			
	PLANS, GUIDELINES AND REQUIREMENTS			
SUBCHAPTER A	WATER CONSERVATION PLANS			
RULE §288.2	Water Conservation Plans for Municipal Uses by Public Water			
	Suppliers			

(a) A water conservation plan for municipal water use by public water suppliers must provide information in response to the following. If the plan does not provide information for each requirement, the public water supplier shall include in the plan an explanation of why the requirement is not applicable.

(1) Minimum requirements. All water conservation plans for municipal uses by public water suppliers must include the following elements:

(A) a utility profile in accordance with the Texas Water Use Methodology, including, but not limited to, information regarding population and customer data, water use data (including total gallons per capita per day (GPCD) and residential GPCD), water supply system data, and wastewater system data;

(B) a record management system which allows for the classification of water sales and uses into the most detailed level of water use data currently available to it, including, if possible, the sectors listed in clauses (i) - (vi) of this subparagraph. Any new billing system purchased by a public water supplier must be capable of reporting detailed water use data as described in clauses (i) - (vi) of this subparagraph:

(i) residential;

- (I) single family;
- (II) multi-family;
- (ii) commercial;

(iii) institutional;

(iv) industrial;

(v) agricultural; and,

(vi) wholesale.

(C) specific, quantified five-year and ten-year targets for water savings to include goals for water loss programs and goals for municipal use in total GPCD and residential GPCD. The goals established by a public water supplier under this subparagraph are not enforceable;

(D) metering device(s), within an accuracy of plus or minus 5.0% in order to measure and account for the amount of water diverted from the source of supply;

(E) a program for universal metering of both customer and public uses of water, for meter testing and repair, and for periodic meter replacement;

(F) measures to determine and control water loss (for example, periodic visual inspections along distribution lines; annual or monthly audit of the water system to determine illegal connections; abandoned services; etc.);

(G) a program of continuing public education and information regarding water conservation;

(H) a water rate structure which is not "promotional," i.e., a rate structure which is costbased and which does not encourage the excessive use of water;

(I) a reservoir systems operations plan, if applicable, providing for the coordinated operation of reservoirs owned by the applicant within a common watershed or river basin in order to optimize available water supplies; and

(J) a means of implementation and enforcement which shall be evidenced by:

 (i) a copy of the ordinance, resolution, or tariff indicating official adoption of the water conservation plan by the water supplier; and

(ii) a description of the authority by which the water supplier will implement and enforce the conservation plan; and

(K) documentation of coordination with the regional water planning groups for the service area of the public water supplier in order to ensure consistency with the appropriate approved regional water plans. (2) Additional content requirements. Water conservation plans for municipal uses by public drinking water suppliers serving a current population of 5,000 or more and/or a projected population of 5,000 or more within the next ten years subsequent to the effective date of the plan must include the following elements:

 (A) a program of leak detection, repair, and water loss accounting for the water transmission, delivery, and distribution system;

(B) a requirement in every wholesale water supply contract entered into or renewed after official adoption of the plan (by either ordinance, resolution, or tariff), and including any contract extension, that each successive wholesale customer develop and implement a water conservation plan or water conservation measures using the applicable elements in this chapter. If the customer intends to resell the water, the contract between the initial supplier and customer must provide that the contract for the resale of the water must have water conservation requirements so that each successive customer in the resale of the water will be required to implement water conservation measures in accordance with the provisions of this chapter.

(3) Additional conservation strategies. Any combination of the following strategies shall be selected by the water supplier, in addition to the minimum requirements in paragraphs (1) and (2) of this subsection, if they are necessary to achieve the stated water conservation goals of the plan. The commission may require that any of the following strategies be implemented by the water supplier if the commission determines that the strategy is necessary to achieve the goals of the water conservation plan:

(A) conservation-oriented water rates and water rate structures such as uniform or increasing block rate schedules, and/or seasonal rates, but not flat rate or decreasing block rates;

(B) adoption of ordinances, plumbing codes, and/or rules requiring water-conserving plumbing fixtures to be installed in new structures and existing structures undergoing substantial modification or addition; (C) a program for the replacement or retrofit of water-conserving plumbing fixtures in existing structures;

(D) reuse and/or recycling of wastewater and/or graywater;

(E) a program for pressure control and/or reduction in the distribution system and/or for customer connections;

(F) a program and/or ordinance(s) for landscape water management;

(G) a method for monitoring the effectiveness and efficiency of the water conservation plan; and

(H) any other water conservation practice, method, or technique which the water supplier shows to be appropriate for achieving the stated goal or goals of the water conservation plan.
(b) A water conservation plan prepared in accordance with 31 TAC §363.15 (relating to Required Water Conservation Plan) of the Texas Water Development Board and substantially meeting the requirements of this section and other applicable commission rules may be submitted to meet application requirements in accordance with a memorandum of understanding between the commission and the Texas Water Development Board.
(c) A public water supplier for municipal use shall review and update its water conservation plan, as appropriate, based on an assessment of previous five-year and ten-year targets and any other new or updated information. The public water supplier for municipal use shall review and update the next revision of its water conservation plan every five years to coincide with the regional water planning group.

Source Note: The provisions of this §288.2 adopted to be effective May 3, 1993, 18 TexReg 2558; amended to be effective February 21, 1999, 24 TexReg 949; amended to be effective April 27, 2000, 25 TexReg 3544; amended to be effective October 7, 2004, 29 TexReg 9384; amended to be effective December 6, 2012, 37 TexReg 9515

a destrugt of management and a second operation of the second operation of the second operation. The second second second second second operation of the second second

RULE §288.5	Water Conservation Plans for Wholesale Water Suppliers
SUBCHAPTER A	WATER CONSERVATION PLANS
CHAPTER 288	WATER CONSERVATION PLANS, DROUGHT CONTINGENCY PLANS, GUIDELINES AND REQUIREMENTS
PART 1	TEXAS COMMISSION ON ENVIRONMENTAL QUALITY
TITLE 30	ENVIRONMENTAL QUALITY

A water conservation plan for a wholesale water supplier must provide information in response to each of the following paragraphs. If the plan does not provide information for each requirement, the wholesale water supplier shall include in the plan an explanation of why the requirement is not applicable.

(1) Minimum requirements. All water conservation plans for wholesale water suppliers must include the following elements:

(A) a description of the wholesaler's service area, including population and customer data, water use data, water supply system data, and wastewater data;

(B) specific, quantified five-year and ten-year targets for water savings including, where appropriate, target goals for municipal use in gallons per capita per day for the wholesaler's service area, maximum acceptable water loss, and the basis for the development of these goals. The goals established by wholesale water suppliers under this subparagraph are not enforceable;

(C) a description as to which practice(s) and/or device(s) will be utilized to measure and account for the amount of water diverted from the source(s) of supply;

(D) a monitoring and record management program for determining water deliveries, sales, and losses;

(E) a program of metering and leak detection and repair for the wholesaler's water storage, delivery, and distribution system;

(F) a requirement in every water supply contract entered into or renewed after official adoption of the water conservation plan, and including any contract extension, that each successive wholesale customer develop and implement a water conservation plan or water conservation measures using the applicable elements of this chapter. If the customer intends to resell the water, then the contract between the initial supplier and customer must provide

that the contract for the resale of the water must have water conservation requirements so that each successive customer in the resale of the water will be required to implement water conservation measures in accordance with applicable provisions of this chapter;

(G) a reservoir systems operations plan, if applicable, providing for the coordinated operation of reservoirs owned by the applicant within a common watershed or river basin. The reservoir systems operations plans shall include optimization of water supplies as one of the significant goals of the plan;

(H) a means for implementation and enforcement, which shall be evidenced by a copy of the ordinance, rule, resolution, or tariff, indicating official adoption of the water conservation plan by the water supplier; and a description of the authority by which the water supplier will implement and enforce the conservation plan; and

(I) documentation of coordination with the regional water planning groups for the service area of the wholesale water supplier in order to ensure consistency with the appropriate approved regional water plans.

(2) Additional conservation strategies. Any combination of the following strategies shall be selected by the water wholesaler, in addition to the minimum requirements of paragraph (1) of this section, if they are necessary in order to achieve the stated water conservation goals of the plan. The commission may require by commission order that any of the following strategies be implemented by the water supplier if the commission determines that the strategies are necessary in order for the conservation plan to be achieved:

(A) conservation-oriented water rates and water rate structures such as uniform or increasing block rate schedules, and/or seasonal rates, but not flat rate or decreasing block rates;

(B) a program to assist agricultural customers in the development of conservation pollution prevention and abatement plans;

(C) a program for reuse and/or recycling of wastewater and/or graywater; and

(D) any other water conservation practice, method, or technique which the wholesaler shows to be appropriate for achieving the stated goal or goals of the water conservation plan.

(3) Review and update requirements. The wholesale water supplier shall review and update its water conservation plan, as appropriate, based on an assessment of previous five-year and ten-year targets and any other new or updated information. A wholesale water supplier shall review and update the next revision of its water conservation plan every five years to coincide with the regional water planning group.

Source Note: The provisions of this §288.5 adopted to be effective May 3, 1993, 18 TexReg 2558; amended to be effective February 21, 1999, 24 TexReg 949; amended to be effective April 27, 2000, 25 TexReg 3544; amended to be effective October 7, 2004, 29 TexReg 9384; amended to be effective December 6, 2012, 37 TexReg 9515

APPENDIX B

TEXAS ADMINISTRATIVE CODE TITLE 30 CHAPTER 288

TCEQ rules governing development of water conservation plans are contained in Title 30, Chapter 288, Subchapter A of the Texas Administrative Code, which is included in this Appendix for reference.

The water conservation plan elements required by TCEQ water conservation rules that are covered in this drought contingency plan are listed below.

Minimum Drought Contingency Plan Requirements for Public Water Suppliers

- 288.20(a)(1)(A) Provisions to Inform Public and Provide Opportunity for Public Input
 Section 2
- 288.20(a)(1)(B) Program for Continuing Public Education and Information Section 2
- 288.20(a)(1)(C) -Coordination with Regional Water Planning Groups Section 2
- 288.20(a)(1)(D) Description of Information to Be Monitored and Criteria for the Initiation and Termination of Water Resource Management Stages – Sections 2
- 288.20(a)(1)(E) Stages for Implementation of Measures in Response to Situations Section 3
- 288.20(a)(1)(F) Specific, Quantified Targets for Water Use Reductions During Water Shortages – Section 3
- 288.20(a)(1)(G) Specific Water Supply or Water Demand Measures to Be Implemented at Each Stage of the Plan – Section 3
- 288.20(a)(1)(H) Procedures for Initiation and Termination of Drought Contingency and Water Emergency Response Stages – Section 2
- 288.20(a)(1)(I) Description of Procedures to Be Followed for Granting Variances to the Plan – Section 2
- 288.20(a)(1)(J) Procedures for Enforcement of Mandatory Water Use Restrictions Section 2
- 288.20(b) TCEQ Notification of Implementation of Mandatory Provisions Sections 2 and 3
- 288.20(c) Review of Drought Contingency and Water Emergency Response Plan Every Five (5) Years – Section 2

Minimum Drought Contingency Plan Requirements for Wholesale Water Suppliers

- 288.22(a)(1) Provisions to Inform the Public and Provide Opportunity for Public Input – Section 2
- 288.22(a)(2) Coordination with the Regional Water Planning Groups Section 2
- 288.22(a)(3) Criteria for Initiation and Termination of Drought Stages Section 3
- 288.22(a)(4) Drought and Emergency Response Stages Section 3
- 288.22(a)(5) Procedures for Initiation and Termination of Drought Stages Section 2
- 288.22(a)(6) Specific, Quantified Targets for Water Use Reductions During Water Shortages – Section 3
- 288.22(a)(7) Specific Water Supply or Water Demand Management Measures to be Implemented during Each Drought Stage – Section 3
- 288.22(a) (8) Provision in Wholesale Contracts to Require Water Distribution According to Texas Water Code Section §11.039 – Sections 2 and 3
- 288.22(a)(9) Procedures for Granting Variances to the Plan Section 2
- 288.22(a)(10) Procedures for Enforcement of Mandatory Restrictions Section 2
- 288.22(b) TCEQ Notification of Implementation of Mandatory Measures Sections 2 and 3
- 288.22(c) Review and Update of the Plan Section 2

RULE §288.20	Drought Contingency Plans for Municipal Uses by Public Water Suppliers
SUBCHAPTER B	DROUGHT CONTINGENCY PLANS
CHAPTER 288	WATER CONSERVATION PLANS, DROUGHT CONTINGENCY PLANS, GUIDELINES AND REQUIREMENTS
PART 1	TEXAS COMMISSION ON ENVIRONMENTAL QUALITY
TITLE 30	ENVIRONMENTAL QUALITY

(a) A drought contingency plan for a retail public water supplier, where applicable, must include the following minimum elements.

(1) Minimum requirements. Drought contingency plans must include the following minimum elements.

(A) Preparation of the plan shall include provisions to actively inform the public and affirmatively provide opportunity for public input. Such acts may include, but are not limited to, having a public meeting at a time and location convenient to the public and providing written notice to the public concerning the proposed plan and meeting.

(B) Provisions shall be made for a program of continuing public education and information regarding the drought contingency plan.

(C) The drought contingency plan must document coordination with the regional water planning groups for the service area of the retail public water supplier to ensure consistency with the appropriate approved regional water plans.

(D) The drought contingency plan must include a description of the information to be monitored by the water supplier, and specific criteria for the initiation and termination of drought response stages, accompanied by an explanation of the rationale or basis for such triggering criteria.

(E) The drought contingency plan must include drought or emergency response stages providing for the implementation of measures in response to at least the following situations:

(i) reduction in available water supply up to a repeat of the drought of record;

(ii) water production or distribution system limitations;

(iii) supply source contamination; or

(iv) system outage due to the failure or damage of major water system components (e.g., pumps).

(F) The drought contingency plan must include specific, quantified targets for water use reductions to be achieved during periods of water shortage and drought. The entity preparing the plan shall establish the targets. The goals established by the entity under this subparagraph are not enforceable.

(G) The drought contingency plan must include the specific water supply or water demand management measures to be implemented during each stage of the plan including, but not limited to, the following:

(i) curtailment of non-essential water uses; and

(ii) utilization of alternative water sources and/or alternative delivery mechanisms with the prior approval of the executive director as appropriate (e.g., interconnection with another water system, temporary use of a non-municipal water supply, use of reclaimed water for non-potable purposes, etc.).

(H) The drought contingency plan must include the procedures to be followed for the initiation or termination of each drought response stage, including procedures for notification of the public.

(I) The drought contingency plan must include procedures for granting variances to the plan.

(J) The drought contingency plan must include procedures for the enforcement of mandatory water use restrictions, including specification of penalties (e.g., fines, water rate surcharges, discontinuation of service) for violations of such restrictions.

(2) Privately-owned water utilities. Privately-owned water utilities shall prepare a drought contingency plan in accordance with this section and incorporate such plan into their tariff.

(3) Wholesale water customers. Any water supplier that receives all or a portion of its water supply from another water supplier shall consult with that supplier and shall include in the drought contingency plan appropriate provisions for responding to reductions in that water supply.

(b) A wholesale or retail water supplier shall notify the executive director within five business days of the implementation of any mandatory provisions of the drought contingency plan.

(c) The retail public water supplier shall review and update, as appropriate, the drought contingency plan, at least every five years, based on new or updated information, such as the adoption or revision of the regional water plan.

Source Note: The provisions of this §288.20 adopted to be effective February 21, 1999, 24 TexReg 949; amended to be effective April 27, 2000, 25 TexReg 3544; amended to be effective October 7, 2004, 29 TexReg 9384

RULE §288.22	Drought Contingency Plans for Wholesale Water Suppliers
SUBCHAPTER B	DROUGHT CONTINGENCY PLANS
	PLANS, GUIDELINES AND REQUIREMENTS
CHAPTER 288	WATER CONSERVATION PLANS, DROUGHT CONTINGENCY
PART 1	TEXAS COMMISSION ON ENVIRONMENTAL QUALITY
TITLE 30	ENVIRONMENTAL QUALITY

(a) A drought contingency plan for a wholesale water supplier must include the following minimum elements.

(1) Preparation of the plan shall include provisions to actively inform the public and to affirmatively provide opportunity for user input in the preparation of the plan and for informing wholesale customers about the plan. Such acts may include, but are not limited to, having a public meeting at a time and location convenient to the public and providing written notice to the public concerning the proposed plan and meeting.

(2) The drought contingency plan must document coordination with the regional water planning groups for the service area of the wholesale public water supplier to ensure consistency with the appropriate approved regional water plans.

(3) The drought contingency plan must include a description of the information to be monitored by the water supplier and specific criteria for the initiation and termination of drought response stages, accompanied by an explanation of the rationale or basis for such triggering criteria. (4) The drought contingency plan must include a minimum of three drought or emergency response stages providing for the implementation of measures in response to water supply conditions during a repeat of the drought-of-record.

(5) The drought contingency plan must include the procedures to be followed for the initiation or termination of drought response stages, including procedures for notification of wholesale customers regarding the initiation or termination of drought response stages.

(6) The drought contingency plan must include specific, quantified targets for water use reductions to be achieved during periods of water shortage and drought. The entity preparing the plan shall establish the targets. The goals established by the entity under this paragraph are not enforceable.

(7) The drought contingency plan must include the specific water supply or water demand management measures to be implemented during each stage of the plan including, but not limited to, the following:

(A) pro rata curtailment of water deliveries to or diversions by wholesale water customers as provided in Texas Water Code, §11.039; and

(B) utilization of alternative water sources with the prior approval of the executive director as appropriate (e.g., interconnection with another water system, temporary use of a nonmunicipal water supply, use of reclaimed water for non-potable purposes, etc.).

(8) The drought contingency plan must include a provision in every wholesale water contract entered into or renewed after adoption of the plan, including contract extensions, that in case of a shortage of water resulting from drought, the water to be distributed shall be divided in accordance with Texas Water Code, §11.039.

(9) The drought contingency plan must include procedures for granting variances to the plan.

(10) The drought contingency plan must include procedures for the enforcement of any mandatory water use restrictions including specification of penalties (e.g., liquidated damages, water rate surcharges, discontinuation of service) for violations of such restrictions.

(b) The wholesale public water supplier shall notify the executive director within five business days of the implementation of any mandatory provisions of the drought contingency plan.

(c) The wholesale public water supplier shall review and update, as appropriate, the drought contingency plan, at least every five years, based on new or updated information, such as adoption or revision of the regional water plan.

Source Note: The provisions of this §288.22 adopted to be effective February 21, 1999, 24 TexReg 949; amended to be effective April 27, 2000, 25 TexReg 3544; amended to be effective October 7, 2004, 29 TexReg 9384

ETERS IN A CAMPACE AND MARKED AND A CAMPACT PLANE IN A CAMPACT PLANE

法规制 网络油油的加强。在在1993年间,他们都是在自己的,他们是你的问题,你们们可以走了。

ene Charte (Merzellek) (Merzellek) (Helfen) – en der versteren erstelste erfore – "Helfen – "Helfen erforen" urfmäleken und Merzelleken ersten erste (Helfen erforeken) erste erste efter Daller ander – efficiel Regenste metroda i ber urgebe Karter da erfore erforeten – banden – handelste urföret andera

Appendix C

TCEQ Water Utility Profile

The following appendix contains the form TCEQ-10218 and/or TCEQ-20162.

n verken som erværigen priserer en egger instrugerska avkar er er strike anderfølger en hat for egder får. Inflødening oppinnskelerer og strikalander for FMC åre. Nor de sliget for Allerender forer men er ereder



Texas Commission on Environmental Quality Water Availability Division MC-160, P.O. Box 13087 Austin, Texas 78711-3087 Telephone (512) 239-4600, FAX (512) 239-2214

Utility Profile and Water Conservation Plan Requirements for Municipal Water Use by Retail Public Water Suppliers

This form is provided to assist retail public water suppliers in water conservation plan assistance in completing this form or in developing your plan, please contact the Conservation staff of the Resource Protection Team in the Water Availability Division at (512) 239-4600.

Water users can find best management practices (BMPs) at the Texas Water Development Board's website <u>http://www.twdb.texas.gov/conservation/BMPs/index.asp</u>. The practices are broken out into sectors such as Agriculture, Commercial and Institutional, Industrial, Municipal and Wholesale. BMPs are voluntary measures that water users use to develop the required components of Title 30, Texas Administrative Code, Chapter 288. BMPs can also be implemented in addition to the rule requirements to achieve water conservation goals.

Contact Information

Name of Water Supplier:	Cash Special Utility District	
Address:	P. O. Box 81229	
Telephone Number:	(903 - 883-2695	Fax: ()
Water Right No.(s):	05-4669, 05-4670, 05-4670	

Regional Water Planning Group:	C & D	
Water Conservation Coordinator (or person responsible for implementing conservation program):	Heath McGee	Phone: (903) 883-2695
Form Completed by:	Heath McGee	
Title:	Asst. General Manager	
Signature:		Date: / /

A water conservation plan for municipal use by retail public water suppliers must include the following requirements (as detailed in 30 TAC Section 288.2). If the plan does not provide information for each requirement, you must include in the plan an explanation of why the

requirement is not applicable.

TCEQ-10218 (Rev. 04/2022)

Page 1 of 12

Utility Profile

POPULATION AND CUSTOMER DATA I.

- A. Population and Service Area Data
 - 1. Attach a copy of your service-area map and, if applicable, a copy of your Certificate of Convenience and Necessity (CCN).
 - 2. Service area size (in square miles): 250 (Please attach a copy of service-area map)
 - 3. Current population of service area: 21,280
 - 4. Current population served for:
 - a. Water 21,280
 - b. Wastewater



TCEQ-10218 (Rev. 04/2022)

Page 2 of 12

5. Population served for previous five years:

Year	Population
------	------------

2019	18762
2020	19801

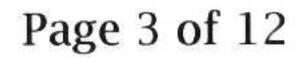
2021	20288
2022	20876
2023	23679

6. Projected population for service area in the following decades:

Year	Population	
0000	01406	

2020 21406

TCEQ-10218 (Rev. 04/2022)



7. List source or method for the calculation of current and projected population size.
 Current Pop = number of connections times 2.8. Projected growth uses historical data showing 18% overall growth per decade.

B. Customer Data

Senate Bill 181 requires that uniform consistent methodologies for calculating water use and conservation be developed and available to retail water providers and certain other water use sectors as a guide for preparation of water use reports, water conservation plans, and reports on water conservation efforts. <u>A water system must provide the most detailed level of customer and water use data available to it, however, any new billing system purchased must be capable of reporting data for each of the sectors listed below. More guidance can be found at: http://www.twdb.texas.gov/conservation/doc/SB181Guidance.pdf</u>

TCEQ-10218 (Rev. 04/2022)

Page 4 of 12

1. Quantified 5-year and 10-year goals for water savings:

	Historic 5- year Average	Baseline	5-year goal for year 1.2	10-year goal for year 1.2
Total GPCD	86	91	81	77
Residential GPCD	70	80	75	58
Water Loss GPCD	8	4	7	6
Water Loss Percentage	10%	10%	9%	8%

Notes:

Total GPCD = (Total Gallons in System ÷ Permanent Population) ÷ 365 Residential GPCD = (Gallons Used for Residential Use ÷ Residential Population) ÷ 365 Water Loss GPCD = (Total Water Loss ÷ Permanent Population) ÷ 365 Water Loss Percentage = (Total Water Loss ÷ Total Gallons in System) x 100; or (Water Loss GPCD ÷ Total GPCD) x 100

2. Current number of active connections. Check whether multi-family service is counted as **X** Residential or Commercial?

Treated Water Users	Metered	Non-Metered	Totals
Residential	7400		7400
Single-Family			
Multi-Family			
Commercial	186		186
Industrial/Mining	8		8

In a tituti and al

Institutional			
Agriculture			
Other/Wholesale	25	25	-

3. List the number of new connections per year for most recent three years.

Year	2021	2022	2023
Treated Water Users			
Residential	213	296	158
Single-Family			
Multi-Family			
Commercial			
Industrial /Mining			

industrial/mining	
Institutional	
Agriculture	
Other/Wholesale	

TCEQ-10218 (Rev. 04/2022)

Page 5 of 12

4. List of annual water use for the five highest volume customers.

Customer	Use (1,000 gal/year)	Treated or Raw Water	
City of Quinlan	59878	Treated	
City of Lone Oak	21876	Treated	
Aqua Tx	17450	Treated	
New Boston Concrete	3473	Treated	
Deles II eme	0160	Trootod	

- **II. WATER USE DATA FOR SERVICE AREA**
 - A. Water Accounting Data
 - 1. List the amount of water use for the previous five years (in 1,000 gallons).

Indicate whether this is \Box diverted or X treated water.

Year	2019	2020	2021	2022	2023
Month					
January	38361	40866	42737	47533	48297
February	36093	37591	44818	45143	45927
March	35362	35649	44013	38132	40694
April	37654	40911	39838	48820	44519
May	39663	46389	44746	48476	50384
June	44468	59114	41860	70006	57926
July	50922	72963	57155	100808	65788
August	81369	83926	69325	110845	98405
September	71372	73616	71693	95764	107316
October	64758	52357	70921	74009	72660
November	48449	46662	50775	56941	51181
December	37314	43441	43683	49631	44558
Totals	585791	633511	621839	786113	727651

2. Describe how the above figures were determined (e.g, from a master meter located at the point of a diversion from the source or located at a point where raw water enters the treatment plant, or from water sales).

Master Meter at the POE for both sources.

TCEQ-10218 (Rev. 04/2022)

Page 6 of 12

3. Amount of water (in 1,000 gallons) delivered/sold as recorded by the following account types for the past five years.

Year	2019	2020	2021	2022	2023
Account Types					
Residential	466151	516556	502938	623379	556000
Single-Family			(

Multi-Family					
Commercial	12201	12137	14536	21425	33067
Industrial/Mining	56	54	4000	5000	31
Institutional			() ()	13 44	
Agriculture		1 <u>222</u>		() /	
Other/Wholesale	106874	104253	103891	124989	106000

4. List the previous records for water loss for the past five years (the difference between water diverted or treated and water delivered or sold).

Year	Amount (gallons)	Percent %
2023	67619455	13%
2022	2900000	4%
2021	9700000	14%
2020	75897000	11.61%
2019	73288000	12%

- B. Projected Water Demands
 - 1. If applicable, attach or cite projected water supply demands from the applicable Regional Water Planning Group for the next ten years using information such as population trends, historical water use, and economic growth in the service area over the next ten years and any additional water supply requirements from such growth.

III. WATER SUPPLY SYSTEM DATA

- A. Water Supply Sources
 - 1. List all current water supply sources and the amounts authorized (in acre feet) with each.

TCEQ-10218 (Rev. 04/2022)



Water Type	Source	Amount Authorized
Surface Water	SRA	4705 ac/ft
Groundwater		
Other	NTMWD (Lake Lavon)	2464 ac/ft

Treatment and Distribution System (if providing treated water) В.

1. Design daily capacity of system (MGD): 6.3

- 2. Storage capacity (MGD):
 - a. Elevated 1.5
 - b. Ground 2.2
- 3. If surface water, do you recycle filter backwash to the head of the plant?
 - No If yes, approximate amount (MGD): .25 \boxtimes Yes

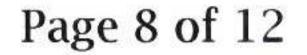
IV. WASTEWATER SYSTEM DATA

- A. Wastewater System Data (if applicable)
 - 1. Design capacity of wastewater treatment plant(s) (MGD):
 - 2. Treated effluent is used for \Box on-site irrigation, \Box off-site irrigation, for \Box plant washdown, and/or for \Box chlorination/dechlorination.

If yes, approximate amount (in gallons per month):

- 3. Briefly describe the wastewater system(s) of the area serviced by the water utility. Describe how treated wastewater is disposed. Where applicable, identify treatment plant(s) with the TCEQ name and number, the operator, owner, and the receiving stream if wastewater is discharged.
- *Wastewater Data for Service Area (if applicable)* В.
 - 1. Percent of water service area served by wastewater system: %
 - 2. Monthly volume treated for previous five years (in 1,000 gallons):

TCEQ-10218 (Rev. 04/2022)



Year				
Month				
January				
February			(. 	
March		. 1		
April	*****	3 <u>8</u>		
May				

June		(
July	77		
August			
September	 		
October			
November			
December	 		
Totals			

TCEQ-10218 (Rev. 04/2022)



Water Conservation Plan

In addition to the utility profile, please attach the following as required by Title 30, Texas Administrative Code, §288.2. Note: If the water conservation plan does not provide information for each requirement, an explanation must be included as to why the requirement is not applicable.

A. Record Management System

The water conservation plan must include a record management system which allows for the classification of water sales and uses in to the most detailed level of water use data currently available to it, including if possible, the following sectors: residential

(single and multi-family), commercial.

B. Specific, Quantified 5 & 10-Year Targets

The water conservation plan must include specific, quantified five-year and ten-year targets for water savings to include goals for water loss programs and goals for municipal use in gallons per capita per day. Note that the goals established by a public water supplier under this subparagraph are not enforceable. These goals must be updated during the five-year review and submittal.

C. Measuring and Accounting for Diversions

The water conservation plan must include a statement about the water suppliers metering device(s), within an accuracy of plus or minus 5.0% in order to measure and account for the amount of water diverted from the source of supply.

D. Universal Metering

The water conservation plan must include and a program for universal metering of both customer and public uses of water, for meter testing and repair, and for periodic meter replacement.

E. Measures to Determine and Control Water Loss

The water conservation plan must include measures to determine and control water loss (for example, periodic visual inspections along distribution lines; annual or monthly audit of the water system to determine illegal connections; abandoned services; etc.).

F. Continuing Public Education & Information

The water conservation plan must include a description of the program of continuing public education and information regarding water conservation by the water supplier.

G. Non-Promotional Water Rate Structure

The water supplier must have a water rate structure which is not "promotional," i.e., a rate structure which is cost-based and which does not encourage the excessive use of water. This rate structure must be listed in the water conservation plan.

H. Reservoir Systems Operations Plan

TCEQ-10218 (Rev. 04/2022)

Page 10 of 12

The water conservation plan must include a reservoir systems operations plan, if applicable, providing for the coordinated operation of reservoirs owned by the applicant within a common watershed or river basin in order to optimize available water supplies.

Enforcement Procedure and Plan Adoption

The water conservation plan must include a means for implementation and enforcement, which shall be evidenced by a copy of the ordinance, rule, resolution, or tariff, indicating official adoption of the water conservation plan by the water supplier; and a description of the authority by which the water supplier will implement and enforce the conservation plan.

- *Coordination with the Regional Water Planning Group(s)*

The water conservation plan must include documentation of coordination with the regional water planning groups for the service area of the public water supplier in order to ensure consistency with the appropriate approved regional water plans.

K. Plan Review and Update

A public water supplier for municipal use shall review and update its water conservation plan, as appropriate, based on an assessment of previous five-year and ten-year targets and any other new or updated information. The public water supplier for municipal use shall review and update the next revision of its water conservation plan not later than May 1, 2009, and every five years after that date to coincide with the regional water planning group. The revised plan must also include an implementation report.



VI. ADDITIONAL REQUIREMENTS FOR LARGE SUPPLIERS

Required of suppliers serving population of 5,000 or more or a projected population of 5,000 or more within the next ten years:

A. Leak Detection and Repair

The plan must include a description of the program of leak detection, repair, and water loss accounting for the water transmission, delivery, and distribution system in order to control unaccounted for uses of water.

Contract Requirements В.

> A requirement in every wholesale water supply contract entered into or renewed after official adoption of the plan (by either ordinance, resolution, or tariff), and including any contract extension, that each successive wholesale customer develop and implement a water conservation plan or water conservation measures using the applicable elements in this chapter. If the customer intends to resell the water, the contract between the initial supplier and customer must provide that the contract for the resale of the water must have water conservation requirements so that each successive customer in the resale of the water will be required to implement water conservation measures in accordance with the provisions of this chapter.

VII. ADDITIONAL CONSERVATION STRATEGIES

TCEQ-10218 (Rev. 04/2022)

Page 11 of 12

Any combination of the following strategies shall be selected by the water supplier, in addition to the minimum requirements of 30 TAC §288.2(1), if they are necessary in order to achieve the stated water conservation goals of the plan. The commission may require by commission order that any of the following strategies be implemented by the water supplier if the commission determines that the strategies are necessary in order for the conservation plan to be achieved:

- 1. Conservation-oriented water rates and water rate structures such as uniform or increasing block rate schedules, and/or seasonal rates, but not flat rate or decreasing block rates;
- 2. Adoption of ordinances, plumbing codes, and/or rules requiring water conserving plumbing fixtures to be installed in new structures and existing structures undergoing substantial modification or addition;
- 3. A program for the replacement or retrofit of water-conserving plumbing fixtures in existing structures;
- 4. A program for reuse and/or recycling of wastewater and/or graywater;
- A program for pressure control and/or reduction in the distribution system and/or for 5. customer connections;
- 6. A program and/or ordinance(s) for landscape water management;
- 7. A method for monitoring the effectiveness and efficiency of the water conservation plan; and
- 8. Any other water conservation practice, method, or technique which the water supplier shows to be appropriate for achieving the stated goal or goals of the water conservation plan.

WATER CONSERVATION PLANS SUBMITTED WITH A WATER RIGHT APPLICATION FOR VIII. **NEW OR ADDITIONAL STATE WATER**

Water Conservation Plans submitted with a water right application for New or Additional State Water must include data and information which:

- 1. support the applicant's proposed use of water with consideration of the water conservation goals of the water conservation plan;
- 2. evaluates conservation as an alternative to the proposed appropriation; and
- 3. evaluates any other feasible alternative to new water development including, but not limited to, waste prevention, recycling and reuse, water transfer and marketing, regionalization, and optimum water management practices and procedures.

Additionally, it shall be the burden of proof of the applicant to demonstrate that no feasible alternative to the proposed appropriation exists and that the requested amount of appropriation is necessary and reasonable for the proposed use.

TCEQ-10218 (Rev. 04/2022)

Page 12 of 12

Appendix D NTMWD Member City and Customer Annual Water Conservation Report

The following appendix contains a blank copy of the NTMWD Member City and Customer Annual Water Conservation Report. This is updated and reviewed by NTMWD on an annual basis.

APPENDIX D NTMWD MEMBER CITY AND CUSTOMER WATER CONSERVATION REPORT Due: March 31 of every year

Contact Information

TWDB Survey Number:	0138350
Name of System:	Cash SUD
PWS ID:	1160018
Contact Name:	Heath McGee
Title:	Asst. General Manager
Email Address:	hmcgee@cashwater.org
Telephone Number:	903-883-2695
Year Covered:	2023

Water System Information

Estimated Water Service Area Population:	23,679	Source:	Cash SUD
# of Backflow Preventers:	1		
Billed Unmetered (MG):	0.00	Description:	
Unbilled Metered (MG):	0.00	Description:	
Unbilled Unmetered (MG):	68.00	Description:	

Water System Information by Delivery Point

Delivery Point	Total System
Peak Day (MG)	4.16
Firm Pumping Capacity (MGD)	8.60
Storage Volume (MG)	1.20

Water Conservation Plan 5- and 10-Year Goals for Water Savings

	5-Year Goal	10-Year Goal	
Total GPCD	8	8	22 Total GPCD = (Total Gallons in System / Permanent Population) / 365
Residential GPCD	8	8	22 Residential GPCD = (Gallons Used for Residential Use / Residential Population) / 365
Water Loss (GPCD)	1	2	10 Water Loss GPCD = (Total Water Loss / Permanent Population) / 365
Water Loss (Percentage)	125	% 10	Water Loss Percentage = (Total Water Loss / Total Gallons in System) x 100; or (Water Loss GPCD / Total GPCD) x 100

				Sales by Category	ategory			
Month	Residential Single Familv	Residential Single Residential Multi- Family	Public/ Institutional	Commercial	Industrial	Agriculture	Metered Irrigation	Direct Reuse
January	33.030		0.603	2.402	0.019			
February	29.212		0.589	2.313	0.017			
March	33.145		0.621	1.927	0.024			
April	36.529		1.242	3.359	0.025			
May	45.924		0.626	2.691	0.018			
June	51.657		1.263	3.005	0.029			
VIU	79.008		1.641	3.642	0.069			
August	90.773		1.203	4.096	0.042			
September	45.513		0.932	2.880	0.017			
October	38.857		0.786	2.733	0.021			
November	34.906		0.723	2.379	0.014			
December	37.193		0.897	2.238	0.017			
# of Connections (or Units)	8.259		5	186	O			

Retail Water Metered by Month (in Million Gallons):

Recorded Supplies from Sources other than NTMWD by Month (in Million Gallons):

	Source 1	Source 2	Source 3	Source 4	Source 5	Source 6	Source 7	Source 8
Name of Water Provider		SRA						
Type of Water		Surface Water						
Name of Source		Lake Tawakoni						
January		39.433						
February		35.401						
March		39.460						
April		36.175						
May		40.322						
June		42.290						
July		48.083						
August		69.962						
September		53.151						
October		43.050						
November		33.286						
December		35.187						

	Sale 1	Sale 2	Sale 3	Sale 4	Sale 5	Sale 6	Sale 7	Sale 8
Buyer Name	City	City Of Lone Oak	Aqua Texas	City Of Caddo Mills				
Type of Water	Surface Water	Surface Water	Surface Water	Surface Water				
Name of Source	Lake Lavon	Lake Tawakoni	Lake Lavon	Lake Tawakoni				
Estimated Water Service Area Population	1,440	601	710	3,030				
January	5.700	2.100	1.492	0.030				
February	4.500	2.200	1.924	0.070				
March	3.900	2.200	1.698	0.040				
April	4.800	1.500	1.103	0.080				
May	4.200	1.400	1.727	1.500				
June	4.900	1.500	1.321	1.200				
July	4.600	1.500	1.245	1.800				
August	5.600	1.800	1.719	0.018				
September	6.200	2.100	1.936	0.037				
October	5.400	1.600	1.510	0.029				
November	6.000	1.690	1.505	0.036				
December	5.200	1.600	1.689	0.059		a service of the serv	A REAL PROPERTY OF THE REAL PR	

Water Sales to Industrial Production Facilities (in Million Gallons):

	Sale 1	Sale 2	Sale 3	Sale 4	Sale 5	Sale 6	Sale 7	Sale 8
	New Boston	360 Tire Crosse	Ountrill Dronartiac	Plas-TX Metal	ICDT IIC			
Buyer Name	Concrete	dhoin aili noc		Recucling				
Type of Water	Surface Water	Surface Water	Surface Water	Surface Water	Surface Water			
Name of Source	Lake Tawakoni	Lake Tawakoni	Lake Tawakoni	Lake Lavon	Lake Tawakoni			
January	0.024	0.125	0.023	0.180	0.026			
February	0.023	0.067	0.019	0.001	0.018			
March	0.025	0.086	0.703	0.001	0.017			
April	0.034	0.089	0.104	0.001	0.010			
Mav	0.032	0.084	0.019	0.000	0.020			
June	0.029	0.069	0.120	0.000	0.094			
VIN	0.025	860.0	0:030	0.001	0.014			
August	0.031	0.120	0.025	0.001	0.020			
September	0.038	0.094	0.066	0.001	0.020			
October	0.031	0.082	0.079	0.001	0.016			
November	0.021	0.072	0.157	0.001	0.017			
December	0.027	0.065	0.170	0.002	0.234			

e

D-9






Describe any Unusual Circumstances



Provide an Update on Progress in Implementation of Conservation Plan





D-11

APPENDIX D NTMWD MEMBER CITY AND CUSTOMER WATER CONSERVATION REPORT Due: March 31 of every year

0138350 Cash SUD	018	Heath McGee	Asst. General Manager	mcgee@cashwater.org	903-883-2695	2023
---------------------	-----	-------------	-----------------------	---------------------	--------------	------

Contact Information TWDB Survey Number: Name of System:

Telephone Number:

Year Covered: Days in Year

Contact Name: Title: Email Address:

PWS ID:

Source: Cash SUD Water System Information Estimated Water Service Area Population: 23,679 # of Backflow Preventers:

Peak Day Usage **Delivery Point**

Average Day (MG) Peak/Average Day Ratio Firm Pumping Capacity (MGD) Storage Volume (MG) Peak Day (MG)

4.10
2.39
1.74
8.60

-----Authorized Co.

Total System Input Volume:	765
Billed Metered:	601
Billed Unmetered (MG):	
Unbilled Metered (MG):	
Unbilled Unmetered (MG):	68
Total Authorized Consumption:	699
Water Loss (MG):	96
Water Loss (gpcd):	11
Water Loss (percent):	13%

Description: Description: Description:

Per Capita Use (Gallons per person per day) Total Use (MG)

765	556	764	45	88	64	88	5
Total Use (MG)	Residential Use (MG)	Municipal Use (MG)	ICIM Use (MG)	Total Per Capita Use (gpcd)	Residential Per Capita Use (gpcd)	Municipal Per Capita Use (gpcd)	ICIM Per Capita Use (gpcd)

D-12

Water Conservation Plan 5- and 10-Year Goals for Water Savings

	82] Total GPCD = (Total Gallons in System / Permanent Population) / 365	82] Residential GPCD = (Gallons Used for Residential Use / Residential Population) / 365	10 Water Loss GPCD = (Total Water Loss / Permanent Population) / 365	10% Water Loss Percentage = (Total Water Loss / Total Gallons in System) x 100; or (Water Loss GPCD / Total GPCD) x 100	
10-Year Goal					
	88	88	12	12%	
5-Year Goal					
5-Ye		_			

Sales by Category

Retail Water Metered by Month (in Million Gallons):

Month	Residential Single Residential Multi-	Residential Multi-	Public/	Commercial	Industrial	Agriculture	Metered	Wholesale	Direct Reuse
	Family	Family	Institutional				Irrigation		
January	33.03		0.60	2.40	0.02			9.32	•
February	29.21		0.59	2.31	0.02			8.69	
March	33.15		0.62	1.93	0.02			7.84	
April	36.53		1.24	3.36	0.03			7.48	
May	45.92		0.63	2.69	0.02			8.83	
June	51.66		1.26	3.01	0.03			8.92	
VIV	79.01		1.64	3.64	0.07			9.15	
August	90.77		1.20	4.10	0.04			9.14	•
September	45.51		0.93	2.88	0.02			10.27	
October	38.86		0.79	2.73	0.02			8.54	-
November	34.91		0.72	2.38	0.01			9.23	
December	37.19		0.00	2.24	0.02			8.55	
TOTAL	555.75		11.13	33.67	0.31			105.96	
# of Connections (or Units)	8,259.00		3.00	186.00	9.00				

Recorded Supplies from Sources by Month (in Million Gallons):

	Deliveries from		Other Sources			Table Construction
Month	NTMWD	SRA				I otal supplies
January	24.44	39.43				63.87
February	15.79	35.40				51.19
March	23.69	39,46	100 million (100 million)			63.15
April	21.63	36.18				57.80
May	27.81	40.32				68.13
June	36.04	42.29				78.33
July	37.60	48.08				85.69
August	52.15	69.96				122.11
September	45.32	53.15				98.47
October	27.47	43.05				70.52
November	21.11	33.29				54.40
December	21.75	35.19		News, and	and the second se	56.94
TOTAL	354.80	- 515.80				870.60

Recorded Supplies by Delivery Point from NTMWD by Month (in Million Gallons):

ALCON.				NTMWD Delivery Point	ry Point				Tatal Custom
MONT	CASH		100 m						inter aystem
January	24.44					a set of the set of the			24.44
February	15.79			a the second second					15.79
March	23.69		Talk of the Walt						23.69
April	21.63								21.63
May	27.81	a summer							27.81
June	36.04	ALL HALL & BAL		A State of the sta	Eliterative services	A CONTRACT OF	and the same strength	A STATE OF A DATE OF A	36.04
July	37.60		and a stand of the						37.60
August	52.15								52.15
September	45.32					STRATE AND			45.32
October	27.47		and the fact that		Lat. Lat. Market Market				27.47
November	21.11	and the second	のない						21.11
December	21.75	No. 1 Workships	「「御見門以本」	State 1 - State					21.75
TOTAL	354.80								354.80

	Sale 1	Sale 2	Sale 3	Sale 4	Sale 5	Sale 6	Sale 7	Sale 8	
Buyer Name	City Of Quinlan	City Of Lone Oak	Aqua Texas	City Of Caddo Mills					Total
Type of Water	Surface Water	Surface Water	Surface Water	Surface Water					Wholesale
Name of Source	Lake Lavon	Lake Tawakoni	Lake Lavon	Lake Tawakoni					Sales
stimated Water Service Area Population	1,440.00	601.00	710.00	3,030.00					5781
	5.70	2.10	1.49	0.03					9.32
	4.50	2.20	1.92	0.07					8.69
	3.90	2.20	1.70	0.04					7.84
	4.80	1.50	1.10	0.08				•	7.48
	4.20	1.40	1.73	1.50			•	•	8.83
	4.90	1.50	1.32	1.20					8.92
	4.60	1.50	1.25	1.80					9.15
	5.60	1.80	1.72	0.02					9.14
	6.20	2.10	1.94	0.04					10.27
	5.40	1.60	1.51	0.03				•	8.54
	6.00	1.69	1.51	0.04					9.23
	5.20	1.60	1.69	0.06				•	8.55
	61.00	21 19	10 07	4 00					100 00

Water Sales to Industrial Production Facilities (in Million Gailons):

	Sale 1	Sale 2	Sale 3	Sale 4	Sale 5	Sale 6	Sale 7	Sale 8	Total
Buyer Name	Buyer Name New Boston Concrete 360 Tire Group	360 Tire Group	OverKill Properties	Plas-TX Metal Recucling	JCPT LLC				Industrial
Type of Water	Surface Water	Surface Water	Surface Water	Surface Water	Surface Water				Production
Name of Source	Lake Tawakoni	Lake Tawakoni	Lake Tawakoni	Lake Lavon	Lake Tawakoni				Facilities sales
	0.02	0.13	0.02	0.18	0.03				0.38
	0.02	0.07	0.02	0.00	0.02				0.13
	0.03	0.09	0.70	0.00	0.02				0.83
	0.03	0.09	0.10	0.00	0.01				0.24
	0.03	0.08	0.02		0.02				0.16
	0.03	0.07	0.12		0.09				0.31
	0.03	0.10	0.03	0.00	0.01				0.17
	0.03	0.12	0.03	0.00	0.02				0.20
	0.04	0.09	0.07	0.00	0.02				0.22
	0.03	0.08	0.08	0.00	0.02				0.21
	0.02	0.07	0.16	0.00	0.02				0.27
	0.03	0.07	0.17	0.00	0.23				0.50
	0.34	1.05	1.52	0.19	0.51				3.60

D-14

Additional Information

Provide an Update on Progress in implementation of Conservation Plan		
What Conservation Measures are Planned for Next Year?		
0o City Limits Differ Significantly from Water Service Area? If so, explain.		
is there any Assistance Requested from the North Texas Municipal Water District?		
	 2 1 2 3	

D-15

Historical Water Use Data for Cash SUD

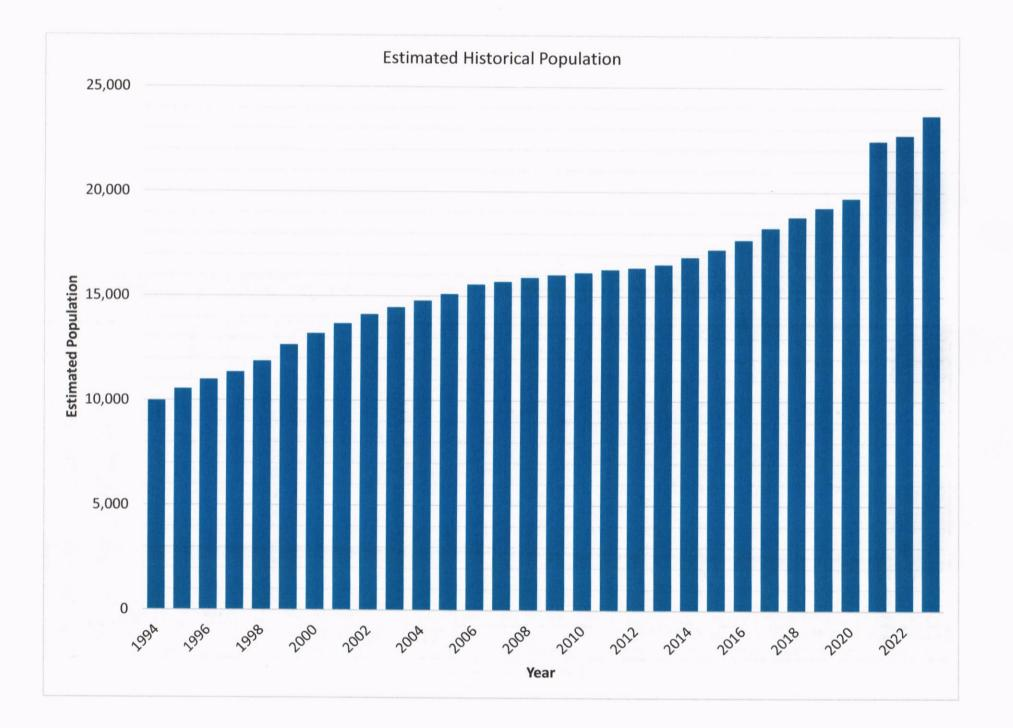
				Deliveries	Other				Metered	Sales by Cate	gory (Million	Gallons)			
Year	Days in Year	Connections	Estimated Population	from NTMWD (MG)	Supplies (MG)	Residential Single Family	Residential Multi- Family	Public/ Institutional	Commercial	Industrial	Agriculture	Metered Irrigation	Wholesale	Direct Reuse	Total
1994	365	3,576	9,988	159	243	232	0	0.00	0.00	0.00	0	0	92	0	32
1995	365	3,770	10,556	157	245	267	0	0.00	0.00	0.00	0	0	69	0	33
1996	366	3,928	10,998	141	268	286	0	0.00	0.00	0.00	0	0	76	0	36
1997	365	4,056	11,357	166	252	288	0	0.00	0.00	0.00	0	0	86	0	37
1998	365	4,243	11,880	210	298	349	0	0.00	0.00	0.00	0	0	113	0	46
1999	365	4,524	12,667	218	340	353	0	0.00	0.00	0.00	0	0	120	0	47
2000	366	4,720	13,216	234	350	375	0	0.00	0.00	0.00	0	0		0	50
2001	365	4,889	13,689	224	321	366	0	0.00	0.00	0.00	0	0	108	0	47
2002	365	5,047	14,132	207	301	346	0	0.00	0.00	0.00	0	0	106	0	45
2003	365	5,167	14,468	245	331	391	0	0.00	0.00	0.00	0	0	106	0	49
2004	366	5,283	14,792	254	326	370	0	0.00	0.00	0.00	0	0	114	0	48
2005	365	5,397	15,111	288	413	473	0	0.00	0.00	0.00	0	0	and the second se	0	59
2006	365	5,565	15,582	293	424	482	0	0.21	0.00	2.17	0	0	114	0	59
2007	365	5,611	15,711	246	358	363	0	0.36	0.00	1.65	0	0	104	0	46
2008	366	5,682	15,910	257	393	417	0	0.00	0.00	0.00	0	0	118	0	53
2009	365	5,729	16,041	239	416	412	0	0.00	0.00	0.00	0	0	108	0	52
2010	365	5,768	16,150	271	476	454	0	0.00	0.00	0.00	0	0	113	0	56
2011	365	5,820	16,296	271	503	516	0	0.00	0.00	0.61	0	0		0	63
2012	366	5,851	16,382	254	420	461	0	0.00	0.00	0.00	0	0	107	0	56
2013	365	5,908	16,542	267	409	446	0	0.00	0.00	0.00	0	0	103	0	54
2014	365	6,036	16,900	233	397	404	0	0.00	0.00	0.00	0	0	97	0	50
2015	365	6,165	17,262	266	466	433	0	0.00	0.00	0.54	0	0	106	0	53
2016	366	6,330	17,724	277	433	435	0	0.00	0.00	0.34	0	0	100	0	53
2017	365	6,535	18,298	260	372	439	0	0.00	22.73	1.81	0	0	103	0	56
2018	365	6,723	18,824	276	417	493	0	0.00	25.17	2.28	0	0		0	62
2019	365	6,884	19,275	272	461	479	0	0.00	25.99	0.56	0	0		0	61
2020	366	7,044	19,723	317	441	527	0	0.00	10.56	0.54	0	0		0	64
2021	365	8,197	22,453	330	454	518	0	0.00	13.23	4.57	0	0		0	63
2022	365	8,300	22,736	361	512	663	0	15.95	14.15	6.74	0	0		0	81
2023	365	8,457	23,679	355	516	556	0	11.13	33.67	0.31	0	0		0	70

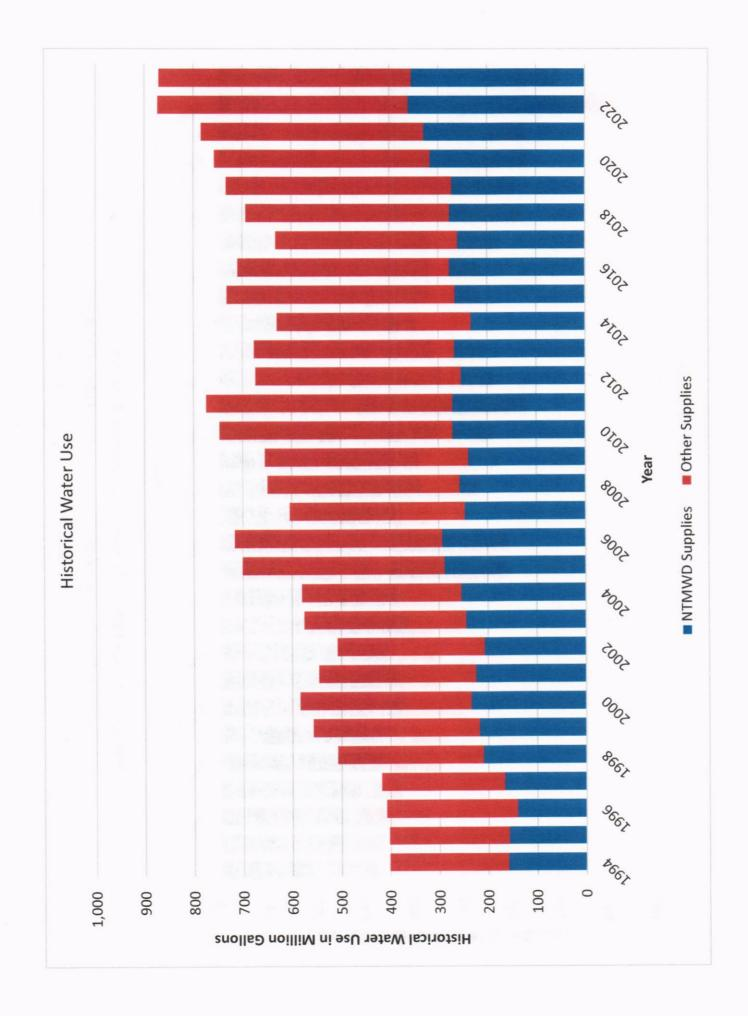
Note: After 2020, Residential sales were divided into single and multi-family classifications. Historical information from the TWDB Water Use Surveys were incorporated where available. The category of 'Other' was removed and replaced with 'Reuse'. Historical volumes for 'Other' were redistributed into the appropriate category when appropriate. These changes were made to be consistent with TWDB terminology.

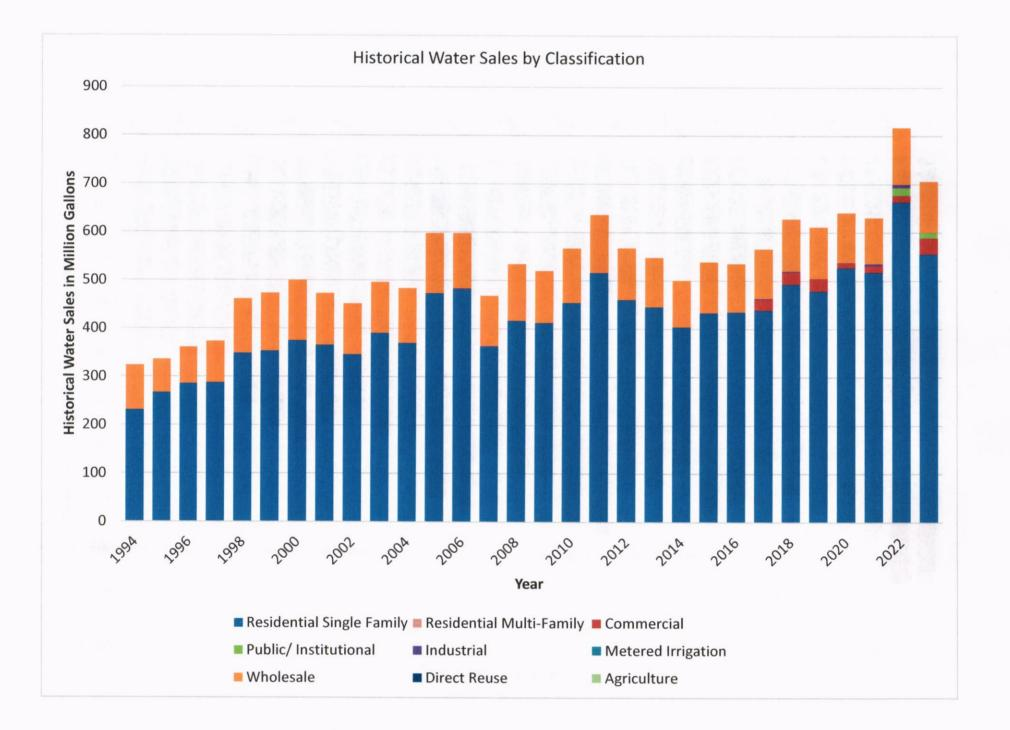
-		T	Total Use		æ	Residential Use					Authorized Consumption	onsumption					Water Loss			
Year Pol	Estimated To Population Ca	Total Per Capita Use Yo (gpcd) Cap	Total 5- Year Per Capita Goal	Total 10- Year Per apita Goal	Residential Per Capita Use (gpcd)	Residential 5- Residential Year Per 10-Year Per Capita Goal Capita Goal	Residential 10-Year Per Capita Goal	Municipal Per Capita Use (gpcd)	ICIM Per Capita Use (gpcd)	Billed Metered (MG)	Billed Unmetered (MG)	Unbilled Metered (MG)	Unbilled Unmetered (MG)	Water Loss (MG)	Water Loss (gpcd)	Water Loss 5- Year Per Capita Goal	Water Loss 10- Year Per Capita Goal	Water Loss (percentage)	Water Loss (percentage) 5-Year Goal	Water Loss (percentage) 10 Year Goal
1004	0 088	85						85			0.00	0.00	0.00	66.48	18			-83%		
1005	10 556	87			69			87	0	336	0.00	0.00	00.00	66.48	17			17%		
1006	10 000	83			12			83			0.00	0.00	0.00	47.14	12			12%		
1007	11 357	08			69			80			0.00	0.00	00.00	44.69	11			11%		
1008	11 880	00			80			91		462	0.00	0.00	0.00	46.22	11			%6		
1000	12 667	56			76			95			0.00	0.00	00.00	84.29	18			15%		
2 8	13 216	96			78			95			0.00	0.00	0.00	84.13	17			14%		
1000	13,689	88			73			88		473	0.00	0.00	0.00	72.10	14			13%		
- 00	14.132	78			67			78			0.00	0.00	00.00	55.82	11			11%		
23	14 468	89			74			89			0.00	0.00	0.00	79.00	15			14%		
P	14 792	86			68			86			0.00	0.00	0.00	96.09	18			17%		
i ve	15 111	104			86			104			0.00	0.00	0.00	102.65	19			15%		
90	15.582	106			85			105			0.00	0.10	12.86	105.30	19			15%		
10	15.711	87			63			87				0.10	12.86	122.72	21			20%		100
8	15.910	91			72			91					32.47	82.15	14			13%		
60	16.041	93			70			93	0				49.69	84.27	14			13%		
0	16.150	107			11			107					49.53	130.10	22			17%		
-	16.296	110			87			110					33.08	103.53	17			13%		
0	16.382	94			17			94	0				33.65	70.98	12			11%		-
	16 542	95			74			95	0				28.12	99.48	16			15%		
4	16.900	86			66	No. All		86		501	0.00		37.12	91.15	15	1		14%		
	17.262	66			69			66	0			0.27	41.07	151.14	24			21%		
9	17.724	94			67			94	0					133.96	21		No. Contraction	19%		
17	18.298	79			66			79	4		0.00			28.90	4		and and and	5%		
18	18.824	85	88	82	72		68	85	4		0.00			52.55	80			%6		
2019	19.275	89	88	82	68		68	89	4	t 505				74.93	11			12%		
20	19.723	16	88	82	73	78	68	91	2					69.30	10	12	10	11%	12%	10%
10	22.453	84	88	82	63		68	83	2		0.00			96.70	12			14%		
2002	22.736	91	88	82	80		1	66	4	1 700		0.22	-	29.43	4	12		4%		
23	23.679	88	88	82	64	88	82	88	5.2		0.00		68.00	95.79	11	10		13%		

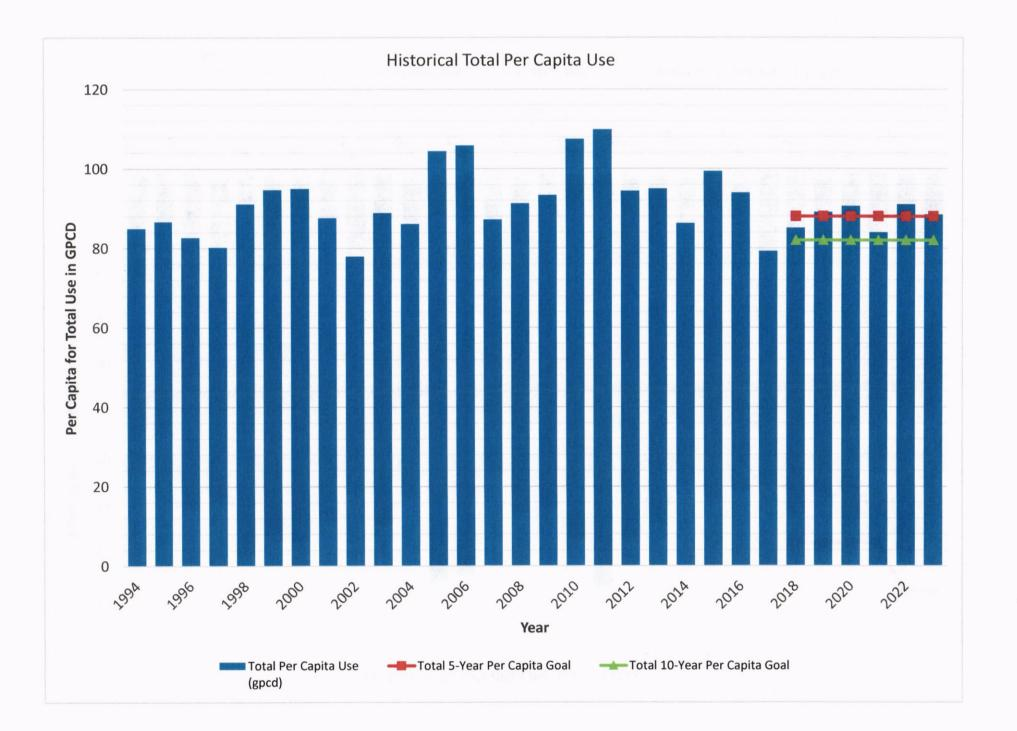
Historical Per Capita Use Data and Water Loss for Cash SUD

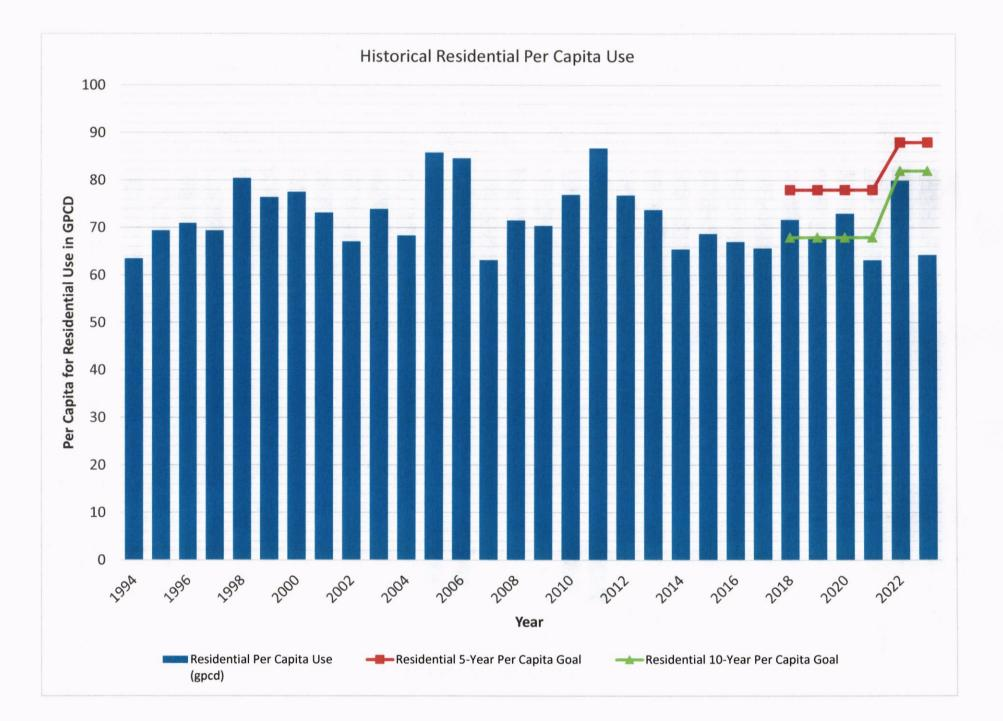
D-6

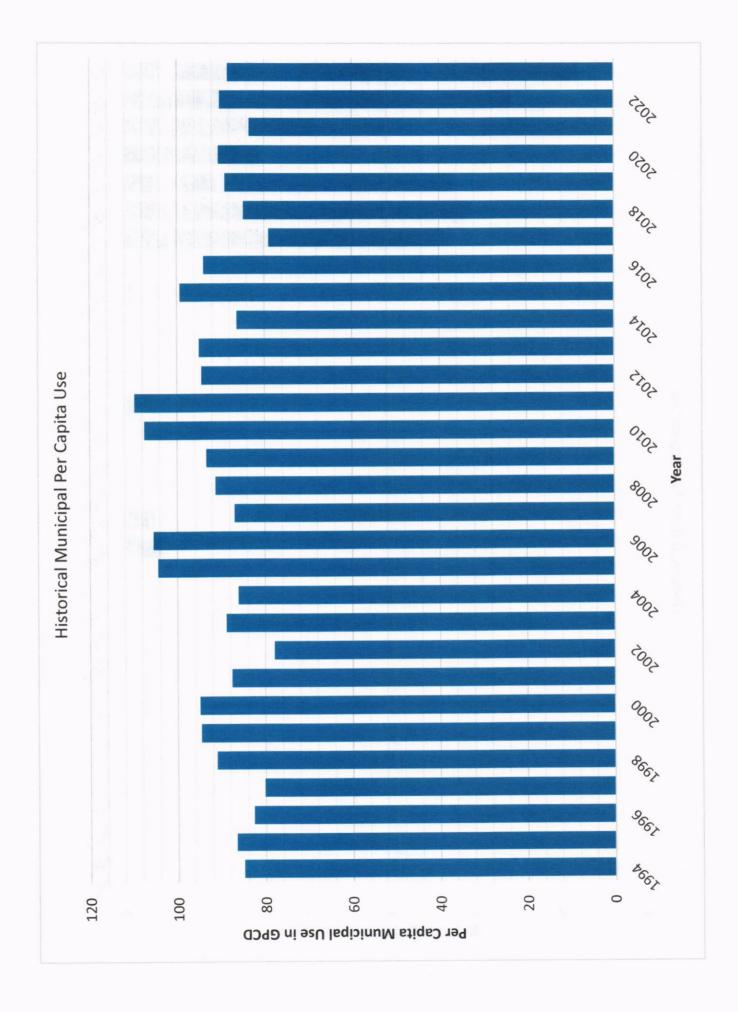


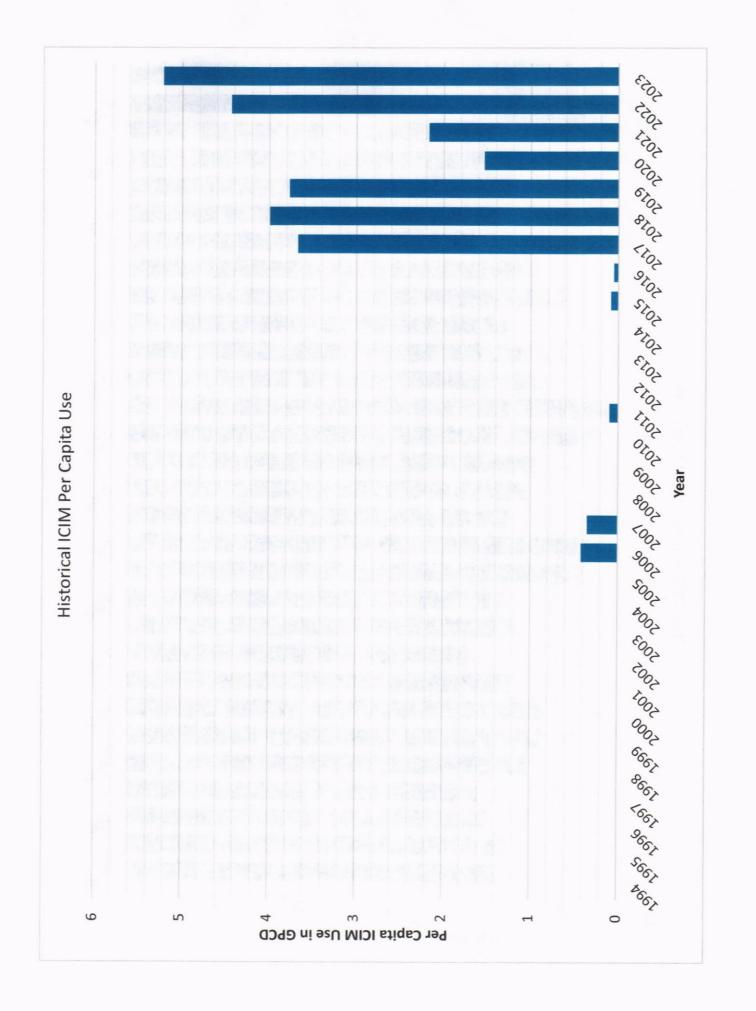


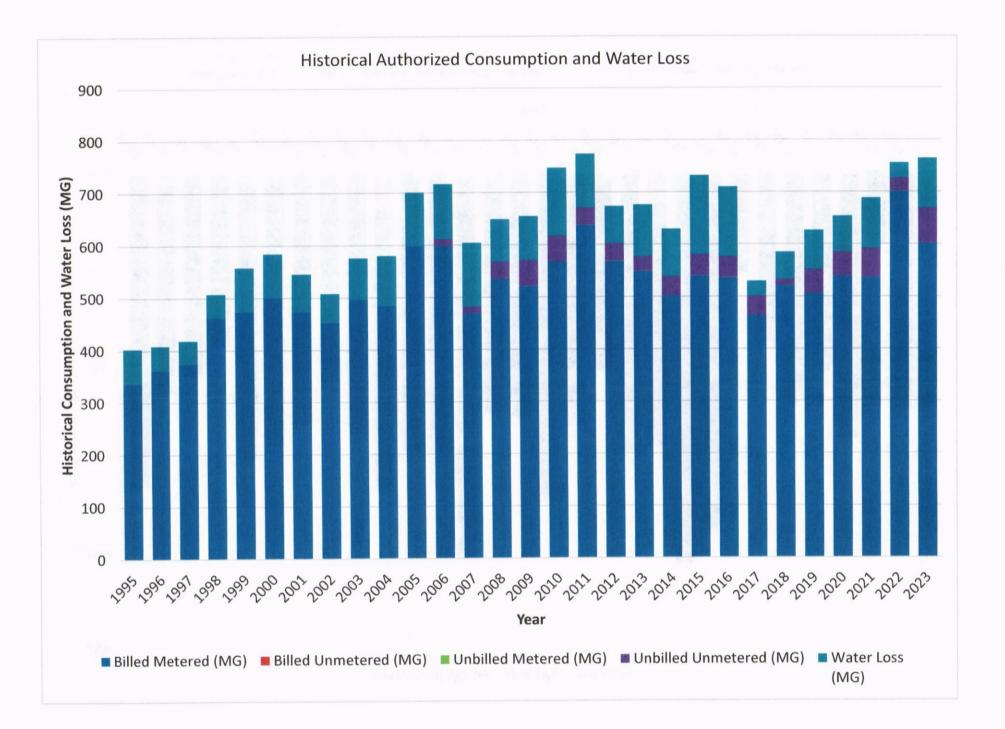


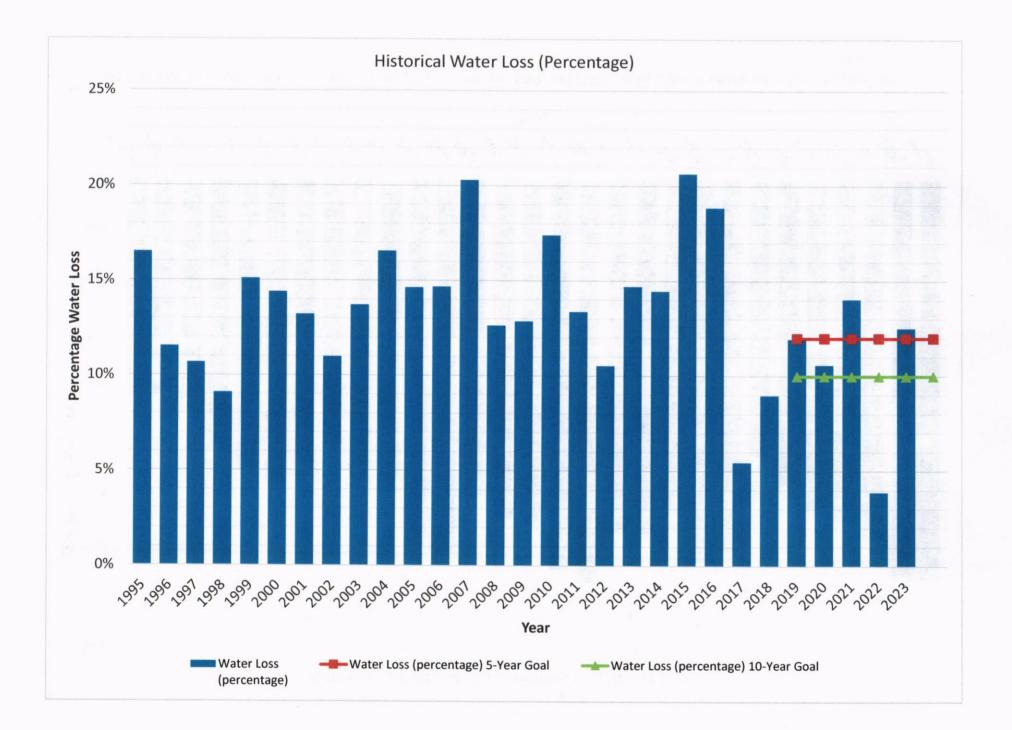












Appendix E

TCEQ Water Conservation Implementation Report

Texas Commission on Environmental Quality

Water Availability Division MC-160, P.O. Box 13087 Austin, Texas 78711-3087 Telephone (512) 239-4600, FAX (512) 239-2214

WATER CONSERVATION IMPLEMENTATION REPORT FORM AND SUMMARY **OF UPDATES/REVISIONS TO WATER CONSERVATION PLAN**

(Texas Water Code §11.1271(b) and Title 30 Texas Administrative Code §288.30(1) to (4))

Please note, this form replaces the following forms: TCEQ-20645 (Non-Public Water Suppliers) and TCEQ-20646 (Public Water Suppliers)

This Form is applicable to the following entities:

- - 1. Water Right Holders of 1,000 acre-feet or more for municipal, industrial, and other non-irrigation uses.
 - 2. Water Right Holders of 10,000 acre-feet or more for irrigation uses.

The above noted entities are required by rule to submit updates to their water conservation plan(s) and water conservation implementation report(s) every five years beginning May 1, 2009. See 30 Texas Administrative Code (TAC) §288.30(1) to (4). Entities must also submit any revisions to their water conservation plan within 90 days of adoption when the plans are revised in between the five-year submittal deadlines. This form may be used for the five-year submittal or when revisions are made to the water conservation plans in the interim periods between five-year submittals. Please complete the form as directed below.

- Water Right Holder Name: Cash Special Utility District 1.
- Water Right Permit or Certificate Nos._____ 2.

Please Indicate by placing an 'X' next to all that Apply to your Entity: 3. Water Right Holder of 1,000 acre-feet or more for non-irrigation uses

> Municipal Water Use by Public Water Supplier Х

Wholesale Public Water Supplier

Industrial Use

Mining Use

Agriculture Non-Irrigation

Water Right Holder of 10,000 acre-feet or more for irrigation uses

Individually-Operated Irrigation System

Agricultural Water Suppliers Providing Water to More Than One User

Water Conservation Implementation Reports/Annual Reports

Water Conservation Annual Reports for the previous five years were submitted to the 4. Texas Water Development Board (TWDB) for each of the uses indicated above as required

by 30 TAC §288.30(10)(C)? Yes × No

TCEQ no longer requires submittal of the information contained in the detailed implementation report previously required in Forms TCEQ-20645 (Non-Public Water Suppliers) and TCEQ-20646 (Public Water Suppliers). However, the Entity must be up-to-date on its Annual Report Submittals to the TWDB.

TCEQ-20645 (revised 04/2022)

Water Conservation Plans

- 5. For the five-year submittal (or for revisions between the five-year submittals), attach your updated or revised Water Conservation Plan for each of the uses indicated in Section 3, above. Every updated or revised water conservation plan submitted must contain each of the minimum requirements found in the TCEQ rules and must be duly adopted by the entity submitting the water conservation plan. Please include evidence that each water conservation plan submitted has been adopted.
 - Rules on minimum requirements for Water Conservation Plans can be found in 30 TAC Chapter 288. <u>http://texreg.sos.state.tx.us/public/readtac%24ext.ViewTAC?tac_view=4&ti=30&pt =1&ch=288
 </u>
 - Forms which include the minimum requirements and other useful information

are also available to assist you. Visit the TCEQ webpage for Water Conservation Plans and Reports. <u>https://www.tceq.texas.gov/permitting/water_rights/</u> <u>wr_technical-resources/conserve.html</u>

Call **512-239-4600** *or email to* **wcp@tceq.texas.gov** *for assistance with the requirements for your water conservation plan(s) and report(s).*

6. For each Water Conservation Plan submitted, list dates and descriptions of the conservation measures implemented, and the actual amount of water saved.

Dates N/A 0%

7. For each Water Conservation Plan submitted, state whether the five and ten-year targets for water savings and water loss were met in your *previous* water conservation plan.

Yes _____ No ___X

If the targets were not met, please provide an explanation as to why any of the targets were not met, including any progress on that particular target.

Growth

TCEQ-20645 (revised 4/2022)

For each five-year submittal, does each water conservation plan submitted contain *updated* five and ten-year targets for water savings and water loss? Yes X No

If yes, please identify where in the water conservation plan the updated targets are located (page, section).

Page 3 Section 3.01

8.

9. In the box below (or in an attachment titled "Summary of Updates or Revisions to Water Conservation Plans), please identify any other revisions/updates made to each water conservation plan that is being updated or revised. Please specify the water conservation plan being updated and the location within the plan of the newly adopted updates or revisions.

See attached The complete conservation plan.

Heath McGee 10. *Form Completed by (Point of Contact):* (If different than name listed above, owner and contact may be different individual(s)/entities)

Contact Person Title/Position: Asst. General Manager Contact Address: P. O. Box 8129 Greenville TX 75404 _Contact Email Address: hmcgee@cashwater.org Contact Phone Number: 903-883-2695

Date:

3

Signature: _____

TCEQ-20645 (revised 04/2022)

Appendix F

Letters to Regional Water Planning



Group and NTMWD





CASH SPECIAL UTILITY DISTRICT P. O. BOX 8129 GREENVILLE, TEXAS 75404-8129 PHONE (903) 883-2695 www.cashwater.org

4/23/2024

Region C Water Planning Group c/o Trinity River Authority P.O. Box 60 Arlington, TX 76004

Dear Chair:

Enclosed please find a copy of the Water Conservation and Water Resource and Emergency Management Plan for Cash Special Utility District. I am submitting a copy of this plan to the Region C Water Planning Group in accordance with the Texas Water Development Board and

Texas Commission on Environmental Quality rules. The plans were adopted on 4/22/2024.

Sincerely,

.

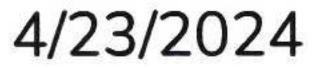
Clay Hodges

General Manager

Cash Special Utility District



CASH SPECIAL UTILITY DISTRICT P. O. BOX 8129 GREENVILLE, TEXAS 75404-8129 PHONE (903) 883-2695 www.cashwater.org



Region D Water Planning Group c/o Riverbend Water Resources District 228 Texas Avenue Suite A New Boston, TX 75570

Dear Chair:

Enclosed please find a copy of the Water Conservation and Water Resource and Emergency Management Plan for Cash Special Utility District. I am submitting a copy of this plan to the Region C Water Planning Group in accordance with the Texas Water Development Board and Texas Commission on Environmental Quality rules. The plans were adopted on 4/22/2024.


-

Sincerely,

Clay Hodges

General Manager

Cash Special Utility District



Appendix G

Adoption of Plans



and the state of t

Special Utility District Order

Adopting Water Conservation Plan

Order No. 4-22-24

AN ORDER ADOPTING A WATER CONSERVATION PLAN FOR THE CASH SPECIAL UTILITY DISTRICT TO PROMOTE THE RESPONSIBLE USE OF WATER AND TO PROVIDE FOR PENALTIES AND/OR THE DISCONNECTION OF WATER SERVICE FOR

NONCOMPLIANCE WITH THE PROVISIONS OF THE WATER CONSERVATION PLAN.

WHEREAS, the Cash Special Utility District (the "District"), recognizes that the amount of water available to its water customers is limited; and

WHEREAS, the District recognizes that due to natural limitations, drought conditions, system failures and other acts of God which may occur, the District cannot guarantee an uninterrupted water supply for all purposes at all times; and

WHEREAS, the Water Code and the regulations of the Texas Commission on Environmental Quality (the "Commission") require that the District adopt a Water Conservation Plan; and

WHEREAS, the District has determined an urgent need in the best interest of the public to adopt a Water Conservation Plan; and

WHEREAS, pursuant to Chapter 65 of the Water Code, the District is authorized to adopt such policies necessary to accomplish the purposes for which it was created, including but not limited to the preservation and conservation of water resources; and

WHEREAS, the Board of Directors of the District desires to adopt the North Texas Municipal Water District (the "NTMWD") Model Water Conservation Plan as official District policy for the conservation of water.

NOW THEREFORE, BE IT ORDERED BY THE BOARD OF DIRECTORS OF THE Cash SPECIAL UTILITY DISTRICT THAT:

Section 1. The Board of Directors hereby approves and adopts the NTMWD Model Water Conservation Plan (the "Plan"), attached hereto as Addendum A, as if recited verbatim herein.

The District commits to implement the requirements and procedures set forth in the adopted Plan.

Section 2. Any customer, defined pursuant to 30 Tex. Admin. Code Chapter 291, failing to comply with the provisions of the Plan shall be subject to a monetary fine as allowed by law, and/or discontinuance of water service by the District. Proof of a culpable mental state is not required for a conviction of an offense under this section. Each day a customer fails to comply with the Plan is a separate violation. The District's authority to seek injunctive or other civil relief available under the law is not limited by this section.

Section 3. The Board of Directors does hereby find and declare that sufficient written notice of the date, hour, place and subject of the meeting adopting this Order was posted at a designated place convenient to the public for the time required by law preceding the meeting, that such place of posting was readily accessible at all times to the general public, and that all of the foregoing was done as required by law at all times during which this Order and the subject matter thereof has been discussed, considered and formally acted upon. The Board of Directors further ratifies, approves and confirms such written notice and the posting thereof.

Section 4. The General Manager or his designee is hereby directed to file a copy of the Plan and this Ordinance with the Commission in accordance with Title 30, Chapter 288 of the Texas Administrative Code.

Section 5. Should any paragraph, sentence, clause, phrase or word of this Order be declared unconstitutional or invalid for any reason, the remainder of this Order shall not be affected.

Section 6. {If Applicable} Order No. [NUMBER], adopted on [Date], is hereby repealed.

Approved and adopted by the Board of Directors on this 22 day of April, 2024.

President, Board of Directors

Attest:





Appendix H

Illegal Water Connections and Theft of Water



APPENDIX H

Special Utility District Order Pertaining to Illegal Water Connections and Theft of Water

Order No. 4-22-24 💋

AN ORDER PERTAINING TO ILLEGAL WATER CONNECTIONS AND/OR THE THEFT OF WATER RELATED TO THE WATER SUPPLY FOR THE CASH SPECIAL UTILITY DISTRICT.

WHEREAS, the Cash Special Utility District (the "District"), recognizes that the amount of water available to its water customers is limited; and

WHEREAS, pursuant to Chapter 65 of the Water Code, the District is authorized to adopt such policies necessary to preserve and conserve available water supplies; and

WHEREAS, the District seeks to adopt an order pertaining to illegal water connections and theft of water.



Section 1. The Board of Directors hereby approves and adopts this Order as described herein.

Section 2. A person commits an offense of theft of water by any of the following actions:

A person may not knowingly tamper, connect to, or alter any component of the (a) District's water system including valves, meters, meter boxes, lids, hydrants, lines, pump stations, ground storage tanks, and elevated storage tanks. This shall include direct or indirect efforts to initiate or restore water service without the approval of the District.

If, without the written consent of the District, the person knowingly causes, suffers or (b) allows the initiation or restoration of water service to the property after termination of service(s). For purposes of this section, it shall be assumed that the owner, occupant, or person in control of the property caused, suffered, or allowed the unlawful initiation or restoration of service(s).

A person may not knowingly make or cause a false report to be made to the District of (C) a reading of a water meter installed for metered billing.

(d) A person commits a separate offense each day that the person performs an act prohibited by this section or fails to perform an act required by this section.

Section 3. An offense under this Order is punishable in accordance with the District's rules and policies regarding rates and may result in disconnection of service.

Section 4. The Board of Directors does hereby find and declare that sufficient written notice of the date, hour, place and subject of the meeting considering this Order was posted at a designated place convenient to the public for the time required by law preceding this meeting, that such place of posting was readily accessible at all times to the general public, and that all of the foregoing was done as required by law at all times during which this Order, and the subject matter thereof has been discussed, considered and formally acted upon. The Board of Directors further ratifies, approves and confirms such written notice and the posting thereof.

Section 5. Should any paragraph, sentence, clause, phrase or word of this Order be declared unconstitutional or invalid for any reason, the remainder of this Order shall not be affected.

Section 6. {If Applicable} Order No. _____, adopted on _____, is hereby repealed.

Approved and adopted by the Board of Directors on this 22 day of April, 2024

President, Board of Directors

Attest:

m

Deputy/Secretary

Appendix I

Landscape Ordinance

This is an example of a basic landscape ordinance which can be adopted or modified for adoption by municipalities or other jurisdictions. Landscape ordinances with a wide variety of formats and levels of complexity have been adopted by the governments of NTMWD Member Cities and Customers to date.

1. PURPOSE

Landscaping is accepted as adding value to property and is in the interest of the general welfare of the City. The provision of landscaped areas also serves to increase the amount of a property that is devoted to pervious surface area which, in turn, helps to reduce the amount of impervious surface area, storm water runoff, and consequent nonpoint pollution in local waterways. Therefore, landscaping is hereafter required of new development, including single and two family uses. Single and two family use requirements are less in scope than those for other uses such as multi family, commercial, institutional, and industrial development. Landscape requirements for these uses are set forth herein.

2. SCOPE AND ENFORCEMENT

The standards and criteria contained within this Section are deemed to be minimum standards and shall apply to all new or altered construction occurring within the City exceeding thirty percent (30%) of the original floor and/or site area. Additionally, any use requiring a Conditional Use Provision (CUP) zoning designation must comply with these landscape standards unless special landscaping standards are otherwise provided for in the ordinance establishing the CUP district. The provisions of this Section shall be administered and enforced by the City Manager or his/her designee. If at any time after the issuance of a certificate of occupancy, the approved landscaping is found to be not in conformance with the standards and criteria of this Section, the City Manager (or his/her designee) shall issue notice to the owner, citing the violation and describing what action is required to comply with this Section. The owner, tenant or agent shall have thirty (30) calendar days from date of said notice to establish/restore the landscaping, as required. If the landscaping is not established/restored within the allotted time, then such person shall be in violation of this Ordinance.

3. PERMITS

No permits shall be issued for building, paving, grading or construction until a detailed landscape plan is submitted and approved by the City Manager or his/her designee, along with the site plan and engineering/construction plans. A landscape plan shall be required as part of the site plan submission, as required in Section ____. The landscape plan may be shown on the site plan (provided the site plan remains clear and legible) or may be drawn on a separate sheet. Prior to the issuance of a certificate of occupancy for any building or structure, all screening and landscaping shall be in place in accordance with the landscape plan. In any case in which a certificate of occupancy is sought at a season of the year in which the City Manager, or his/her designee, determines that it would be impractical to plant trees, shrubs or groundcover, or to successfully establish turf areas, a temporary certificate of occupancy may be issued provided a letter of agreement from the property owner is submitted that states when the installation shall occur. All landscaping required by the landscaping plan shall be installed within six (6) months of the date of the issuance of the certificate of occupancy.

4. LANDSCAPE PLAN

Prior to the issuance of a building, paving, grading or construction permit for any use other than single family detached or two family dwellings, a landscape plan shall be submitted to the City Manager, or his/her designee. The City Manager, or his/her designee, shall review such plans and shall approve same if the plans are in accordance with the criteria of these regulations. If the plans are not in conformance, they shall be disapproved and shall be accompanied by a written statement setting forth the changes necessary for compliance. The landscape plan shall be prepared and by a person knowledgeable in plant material usage and landscape design (e.g., landscape architect, landscape contractor, landscape designer, etc.). For all uses other than single and two family uses, the landscape plan shall be sealed by a registered landscape architect and shall contain the following minimum information:

- A. Minimum scale of one inch (1") equals fifty feet (50'); show scale in both written and graphic form.
- B. Trunk location and caliper size, dripline location, and species of all trees to be preserved. Tree stamps or standard symbols shall not be used unless they indicate true size and location of trees and driplines.
- C. Location of all plant and landscaping material to be used, including plants, paving, benches, screens, fountains, statues, earthen berms, ponds (to include depth of water), topography of site, or other landscape features.
- D. Species and common names of all plant materials to be used.
- E. Size of all plant material to be used (container size, planted height, etc.)
- F. Spacing of plant material where appropriate.
- G. Layout and description of irrigation, sprinkler, or water systems including location of water sources.
- H. Name and address of the person(s) responsible for the preparation of the landscape plan.
- I. North arrow/symbol, and a small map indicating location of the property.
- J. Date of the landscape plan.

5. GENERAL STANDARDS

The following criteria and standards shall apply to landscape materials and installation:

- A. All required landscaped open areas shall be completely covered with living plant material or landscape mulch materials such as shredded hardwood mulch or decomposed granite.
- B. Plant materials shall conform to the standards of the approved plant list for the City and the current edition of the "American Standard for Nursery Stock" (as amended), published by the American Association of Nurserymen. Approved plant lists should Grass seed, sod and other material shall be clean and free of weeds and noxious pests and insects.
- C. Large trees shall have an average spread of crown of greater than fifteen feet (15') at maturity. Trees having a lesser average mature crown of fifteen feet (15') may be substituted by grouping the same so as to create the equivalent of fifteen feet (15') of crown spread. Large trees shall be a minimum of three inches (3") in caliper measured six inches (6") above the ground and ten feet (10') in height at time of planting. Small trees shall be a minimum of two inches (2") in caliper measured six inches (6") above the ground and ten feet (10') in height at time of planting.
- D. Shrubs not of a dwarf variety shall be a minimum of two feet (2') in height when measured immediately after planting. Hedges, where installed for screening purposes, shall be planted and maintained so as to form a continuous, unbroken, solid visual screen which will be six feet (6') high within three (3) years after time of planting (except for parking lot/headlight screens, which shall form a continuous, solid visual screen three feet high within two years after planting).
- E. Vines not intended as ground cover shall be a minimum of two feet (2') in height immediately after planting and may be used in conjunction with fences, screens, or walls to meet landscape screening requirements as set forth.
- F. Grass areas shall be sodded, plugged, sprigged, hydro mulched and/or seeded, except that solid sod shall be used in swales, earthen berms or other areas subject to erosion.
- G. Ground covers used in lieu of grass in whole and in part shall be planted in such a manner as to present a finished appearance and complete coverage within one (1) year of planting.
- H. All automatic, underground irrigation system shall have operational freeze and rain sensors to prevent watering at inappropriate times. Landscaped areas having less than four (4) feet in width shall be irrigated by underground tubing or other capillary system

but not by aboveground spray. Irrigation equipment (except for controllers and weather stations) shall not be visible from public streets or walkways.

 Earthen berms shall have side slopes not to exceed 33.3 percent (three feet (3') of horizontal distance for each one foot (1') of vertical height). All berms shall contain necessary drainage provisions as may be required by the City's Engineer.

6. MINIMUM LANDSCAPING REQUIREMENTS FOR ALL USES OTHER THAN SINGLE- AND TWO-FAMILY RESIDENTIAL DEVELOPMENTS

- A. For all uses other than single and two-family uses, at least twenty percent (20%) of the street yard shall be permanently landscaped area. The street yard shall be defined as the area between the building front and the front property line. For gasoline service stations, the requirement is a minimum of fifteen percent (15%) landscaped area for the entire site, including a six hundred (600) square foot landscaped area at the street intersection corner (if any), which can be counted toward the fifteen percent (15%) requirement.
- B. A minimum fifteen foot (15') landscape buffer adjacent to the right-of-way of any major thoroughfare is required. Corner lots fronting two (2) major thoroughfares shall provide the appropriate required landscape buffer on both street frontages. All other street frontages shall observe a minimum ten foot (10') landscape buffer. One (1) large shade tree shall be required per forty (40) linear feet (or portion thereof) of street frontage. Trees may be grouped or clustered to facilitate site design and to provide an aesthetically pleasing, natural looking planting arrangement. The landscaped buffer area may be included in the required street yard landscape area percentage.
- C. Landscape areas within parking lots should generally be at least one parking space in size, with no landscape area less than fifty (50) square feet in area. Landscape areas shall be no less than five feet (5') wide and shall equal a total of at least sixteen (16) square feet per parking space. There shall be a landscaped area with at least one (1) large tree within sixty feet (60') of every parking space. There shall be a minimum of one (1) large tree planted in the parking area for every ten (10) parking spaces for parking lots having more than twenty (20) spaces. Within parking lots, landscape areas should be located to define parking areas and to assist In clarifying appropriate circulation patterns. A landscape island shall be located at the terminus of all parking rows, and shall contain at least one tree. All landscape areas shall be protected by a monolithic concrete curb or wheel stops, and shall remain free of trash, litter, and car bumper overhangs. The area of parking lot landscaping islands shall be In addition to the required street yard landscape area percentage.

- D. All existing trees which are to be preserved shall be provided with undisturbed, permeable surface area under and extending outward to the existing dripline of the tree. All new trees shall be provided with a permeable surface under the dripline a minimum of five feet (5') by five feet (5').
- E. A minimum of fifty percent (50%) of the total trees required for the property shall be large shade trees as specified on the City's approved plant list. Large trees shall not be used under existing or proposed overhead utility lines.
- F. Necessary driveways from the public right-of-way shall be permitted through all required landscaping in accordance with City regulations.

7. MINIMUM LANDSCAPING REQUIREMENTS FOR SINGLE-FAMILY AND TWO- FAMILY DEVELOPMENTS

- A. For all single family and two family developments, each residential lot shall be planted with at least one (1) large tree having a minimum caliper of three inches (3") in the front yard; and one (1) large tree having a minimum caliper of three inches (3") in the back yard; and one (1) small tree having a minimum caliper of two inches (2") in the front yard; and two (2) small trees having a minimum caliper of two inches (2") in the back yard. Trees shall be from the city's approved plant list.
- B. Only small trees from the city's approved plant list shall be allowed to be planted between the street curb and the right-of-way, unless otherwise specifically approved as part of a Planned Development (PD).

8. SIGHT DISTANCE AND VISIBILITY

Rigid compliance with these landscaping requirements shall not be such as to cause visibility obstructions and/or blind corners at intersections. Whenever an intersection of two (2) or more public right-of-way occurs, a triangular visibility area, as described below, shall be created. Landscape planting within the triangular visibility area shall be designed to provide unobstructed cross visibility at a level between thirty inches (30") and seven feet (7') measured above top of curb. Trees may be permitted in this area provided they are trimmed in such that lateral limbs or foliage extend into the cross visibility area. The triangular areas are:

- A. The areas of property on both sides of the intersection of an alley access way and public right-of-way shall have a triangular visibility area with two (2) sides of each triangle being a minimum of ten feet (10') in length from the point of intersection and the third side being a line connecting the ends of the other two (2) sides.
- **B.** The areas of property located at a corner formed by the intersection of two (2) or more public right-of-ways (or a private driveway onto a public road) shall have a triangular

visibility area with two (2) sides of each triangle being a minimum of twenty five feet (25') in length along the right-of-way lines (or along the driveway curb line and the road right-of-way line) from the point of the intersection and the third side being a line connecting the ends of the other two (2) sides. In the event other visibility obstructions are apparent in the proposed landscape plan, as determined by the City Manager or his/her designee, the requirements set forth herein may be reduced to the extent to remove the conflict.

SAMPLE RECOMMENDED PLANT LIST

These native/adapted plants exhibit a combination of outstanding characteristics in low water use, low maintenance, disease and insect resistance, and appearance.

Large Trees Bur Oak Cedar Elm Chinquapin Oak Lacebark Elm Live Oak Shumard Oak Texas Ash

Medium Trees

Lacey Oak Little Gem Magnolia Shantung Maple Texas Pistache

Narrow-Leaf Trees

Arizona Cypress Bald Cypress Deodar Cedar Eastern Red Cedar Spartan Juniper

Small Trees

Crepe Myrtle Desert Willow Possumhaw Holly Redbud Texas Mountain Laurel Texas Persimmon Tree Yaupon Holly Vitex/Chaste Tree

Tall Shrubs Nellie R. Stevens Holly Oleander Wax Myrtle Yew

Medium/Small Shrubs Agave Boxleaf Euonymus Compact Eleagnus Compact Texas Sage Dwarf Burford Holly Dwarf Yaupon Holly Dwarf Oleander

Indian Hawthorne Knock-Out Red/Pink Rose Lorapetalum Red Yucca Sandankwa Viburnum Softleaf Yucca Spineless Prickly Pear Upright Rosemary Perennials

Autumn Pink/Maroon Sage Black-Eyed Susan Blue Plumbago Gayfeather Indian Blanket Purple Coneflower Russian Sage Skeletonleaf Goldeneye Texas Lantana

Ornamental Grasses

Big Muhly Dwarf Fountain Grass Mexican Feathergrass

Groundcover/Vines

Carolina Jessamine Crossvine Liriope/Giant Liriope Trailing Rosemary

Turf

Bermuda Grass Buffalo Grass Zoysia